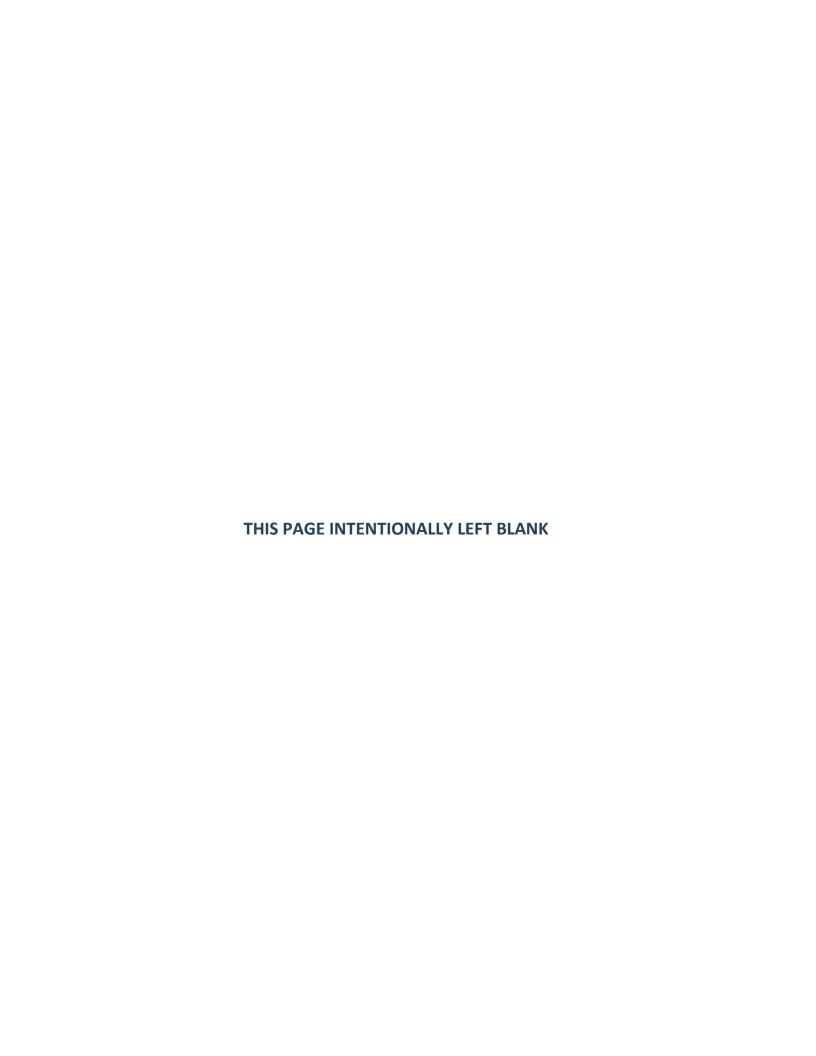
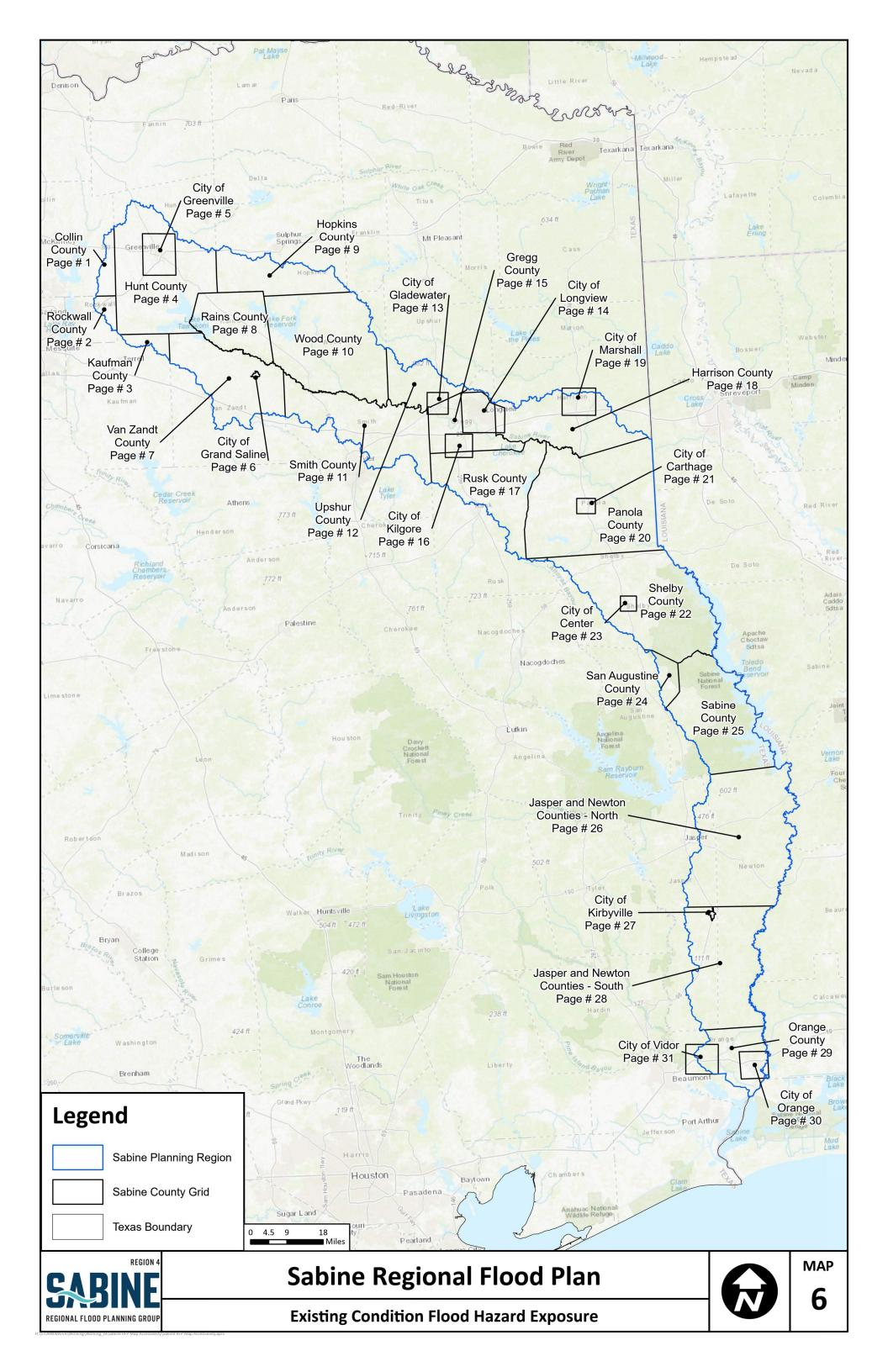
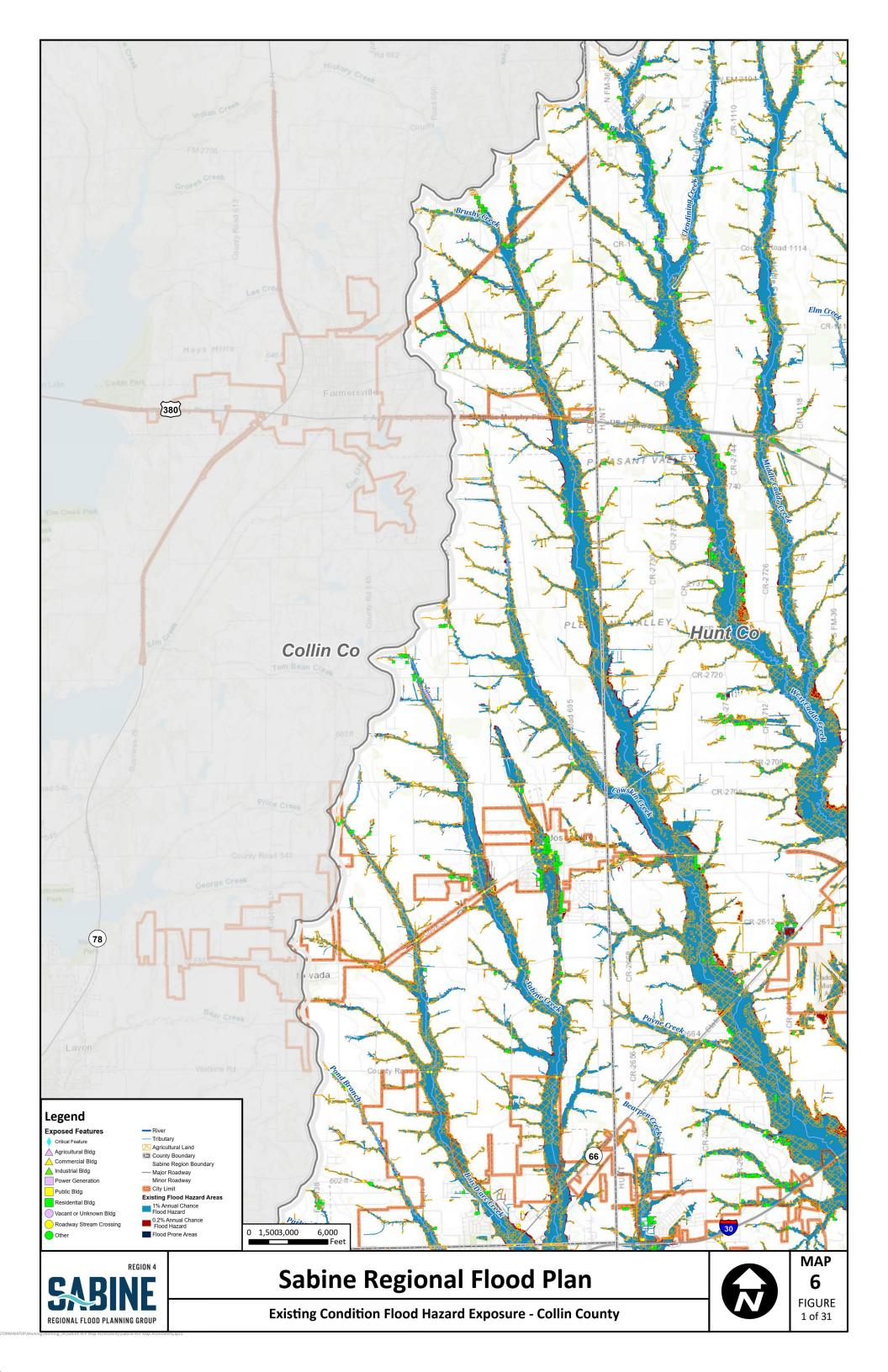
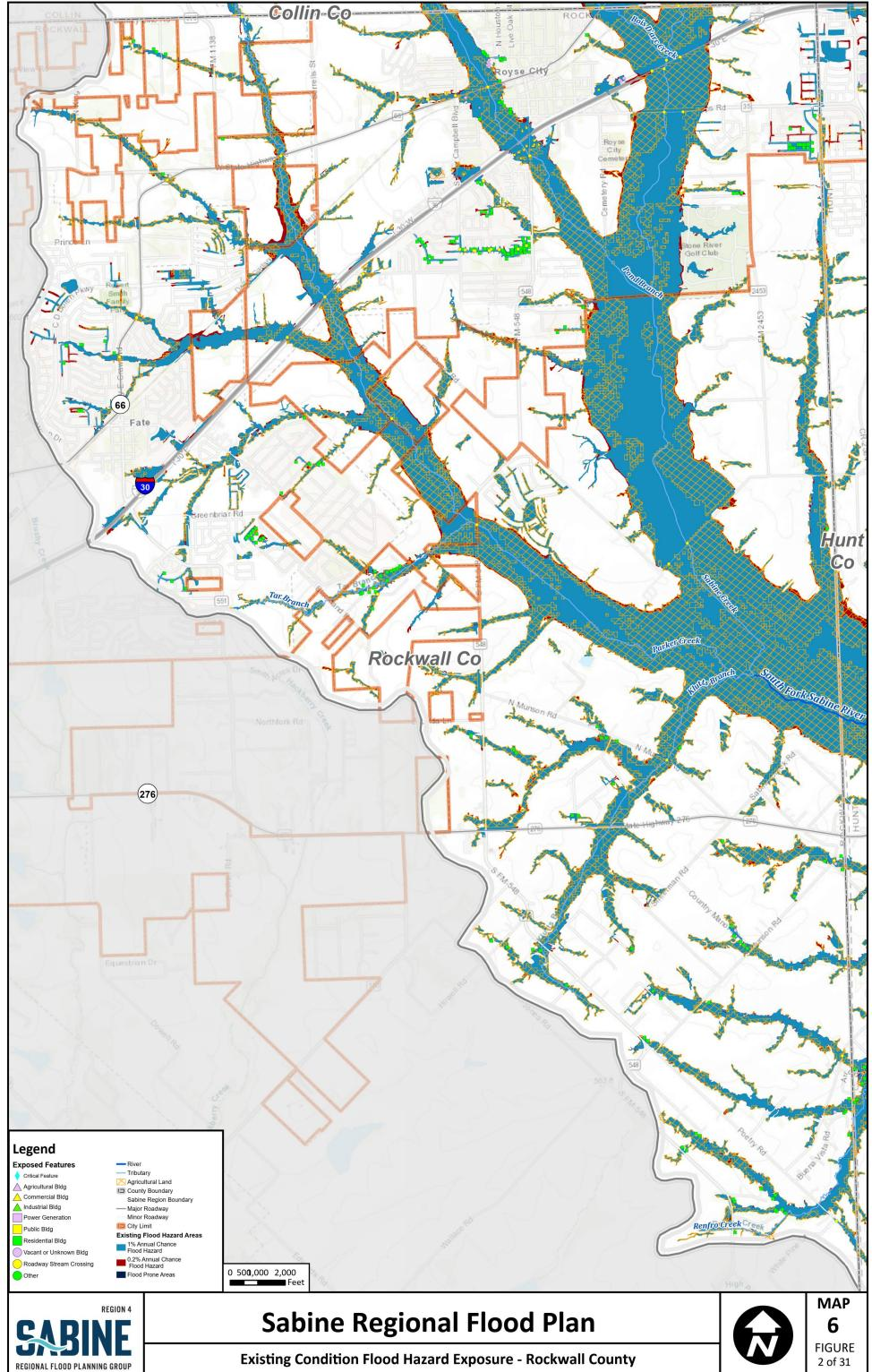
## APPENDIX 2-A SUPPORTING MAPS FOR CHAPTER 2



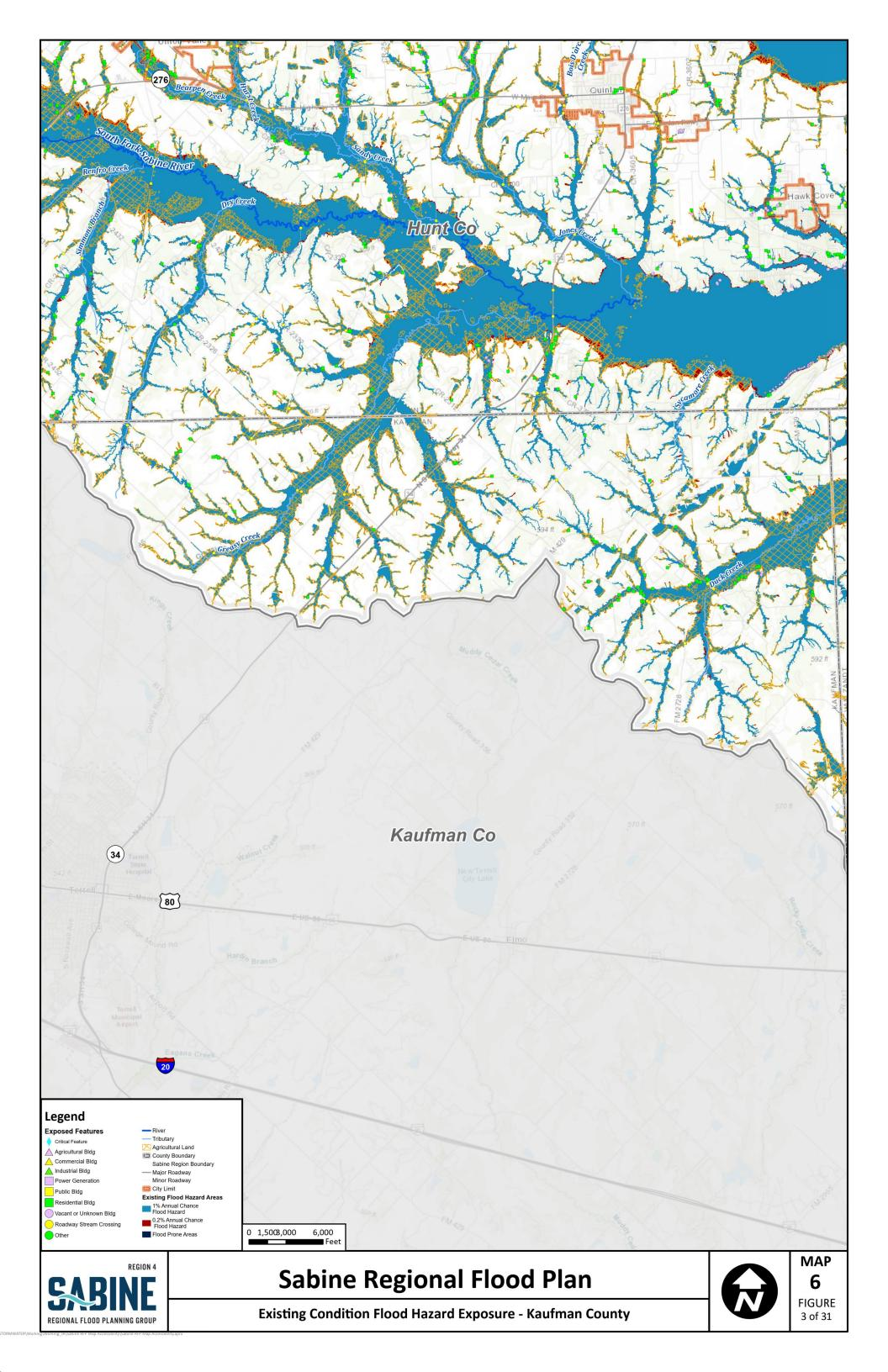


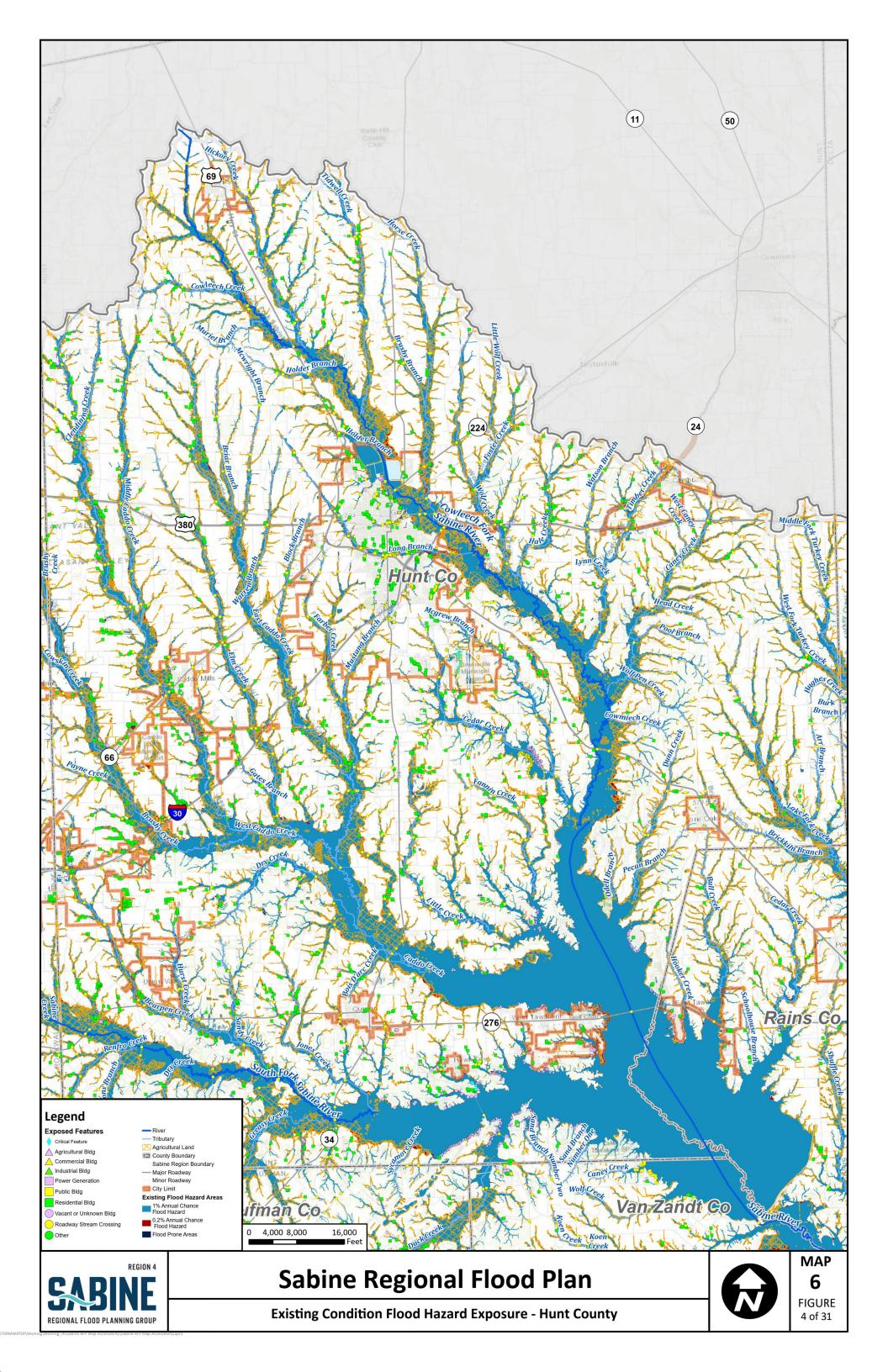


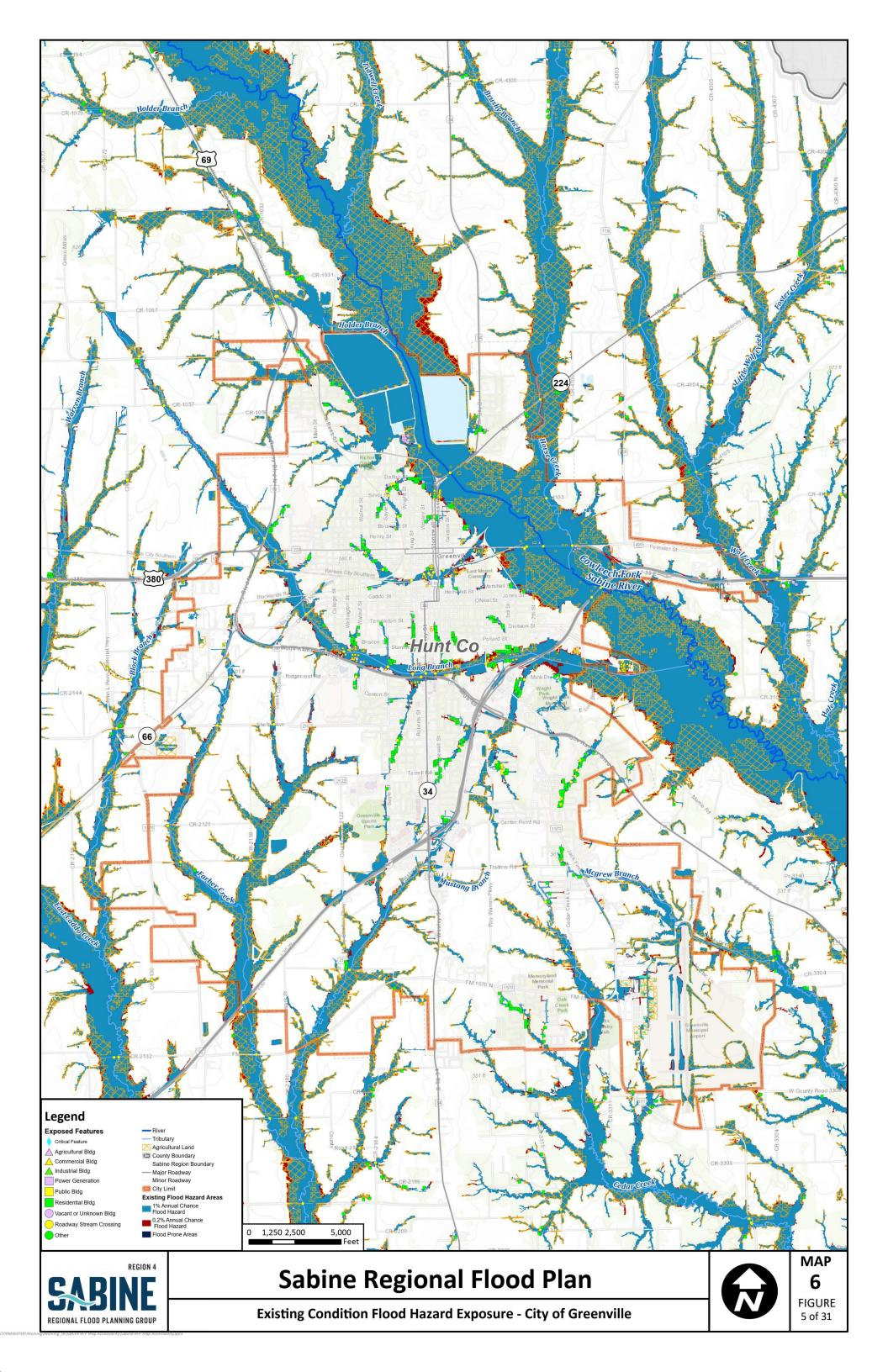


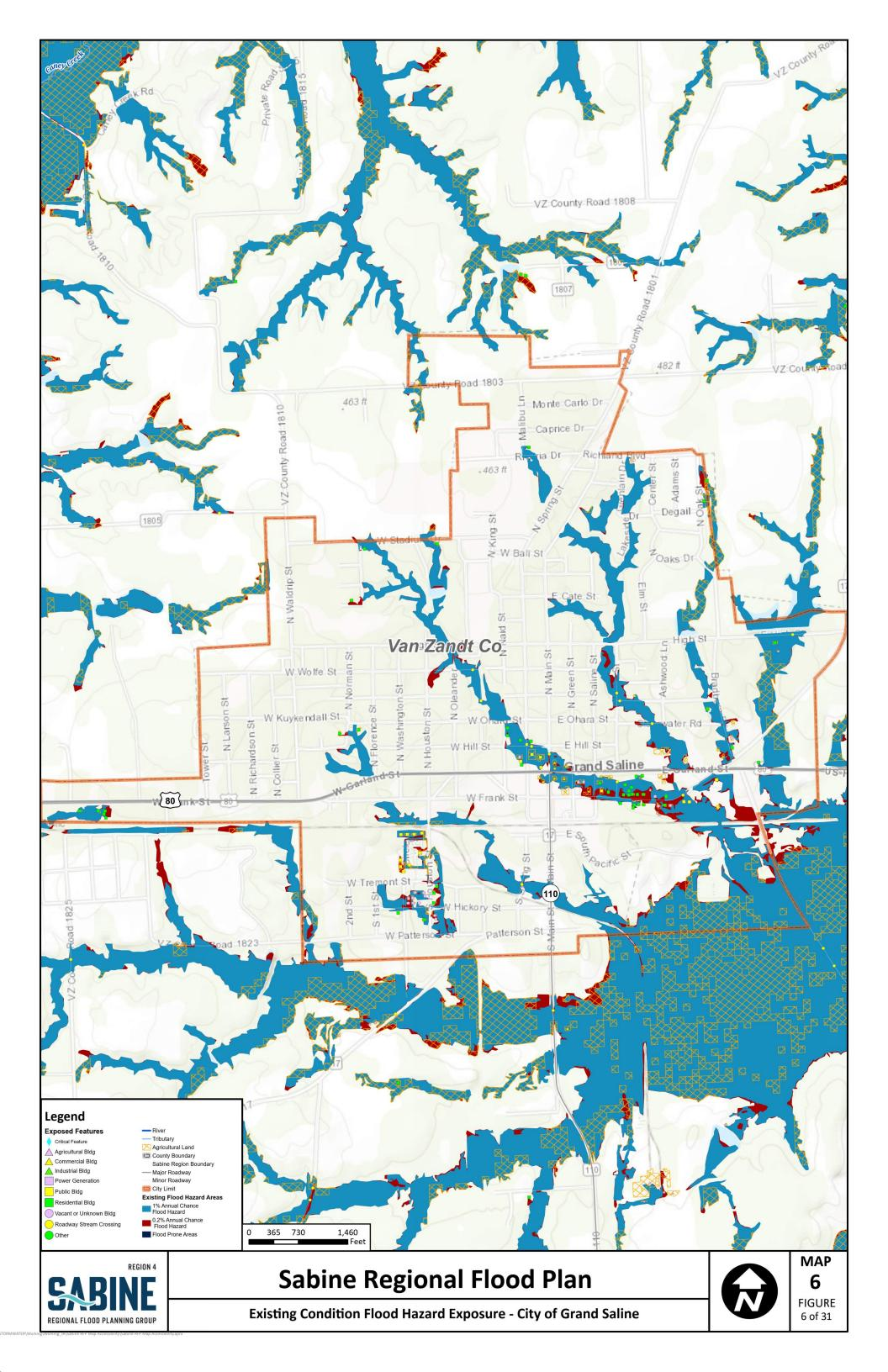


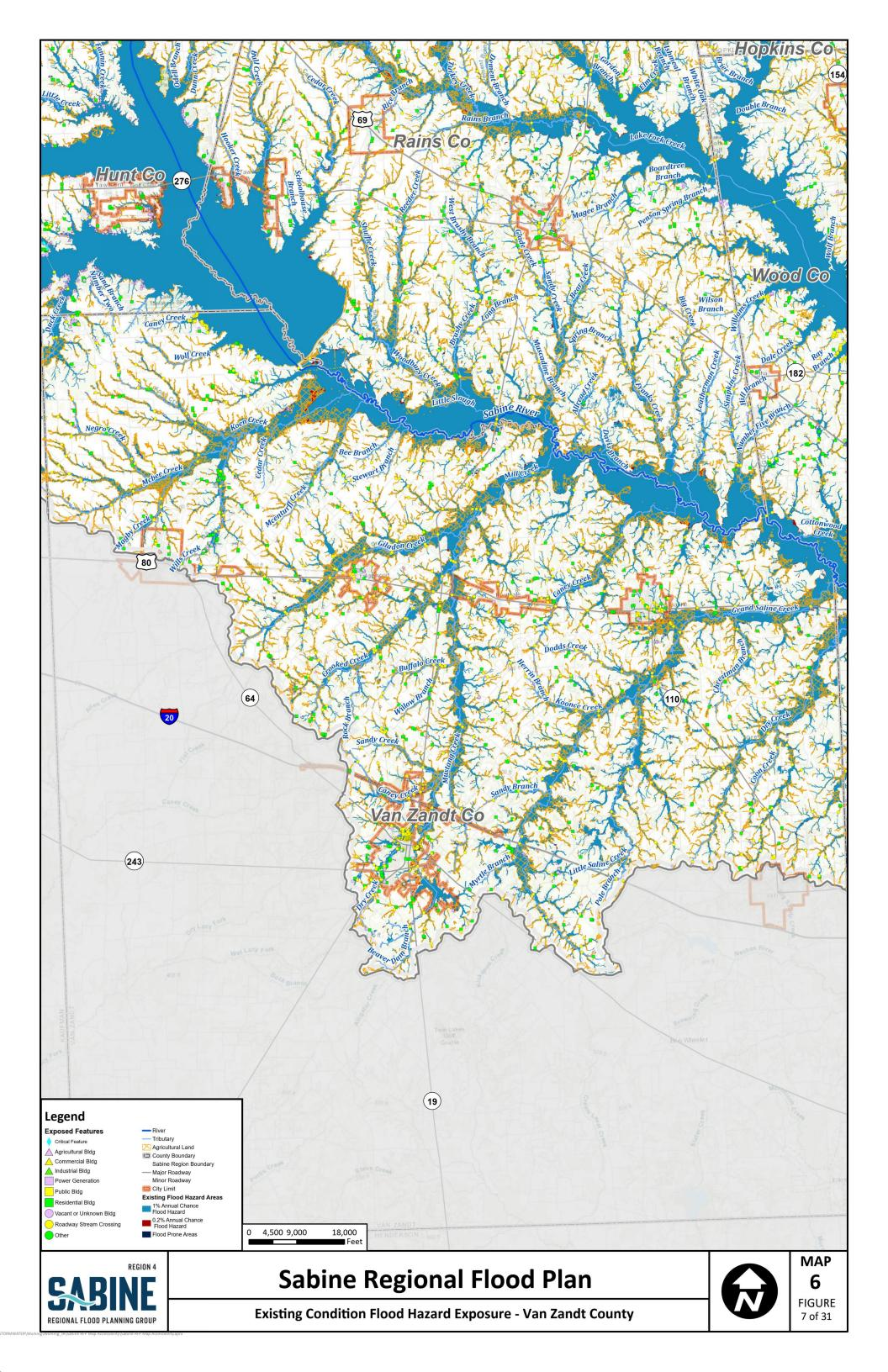
2 of 31

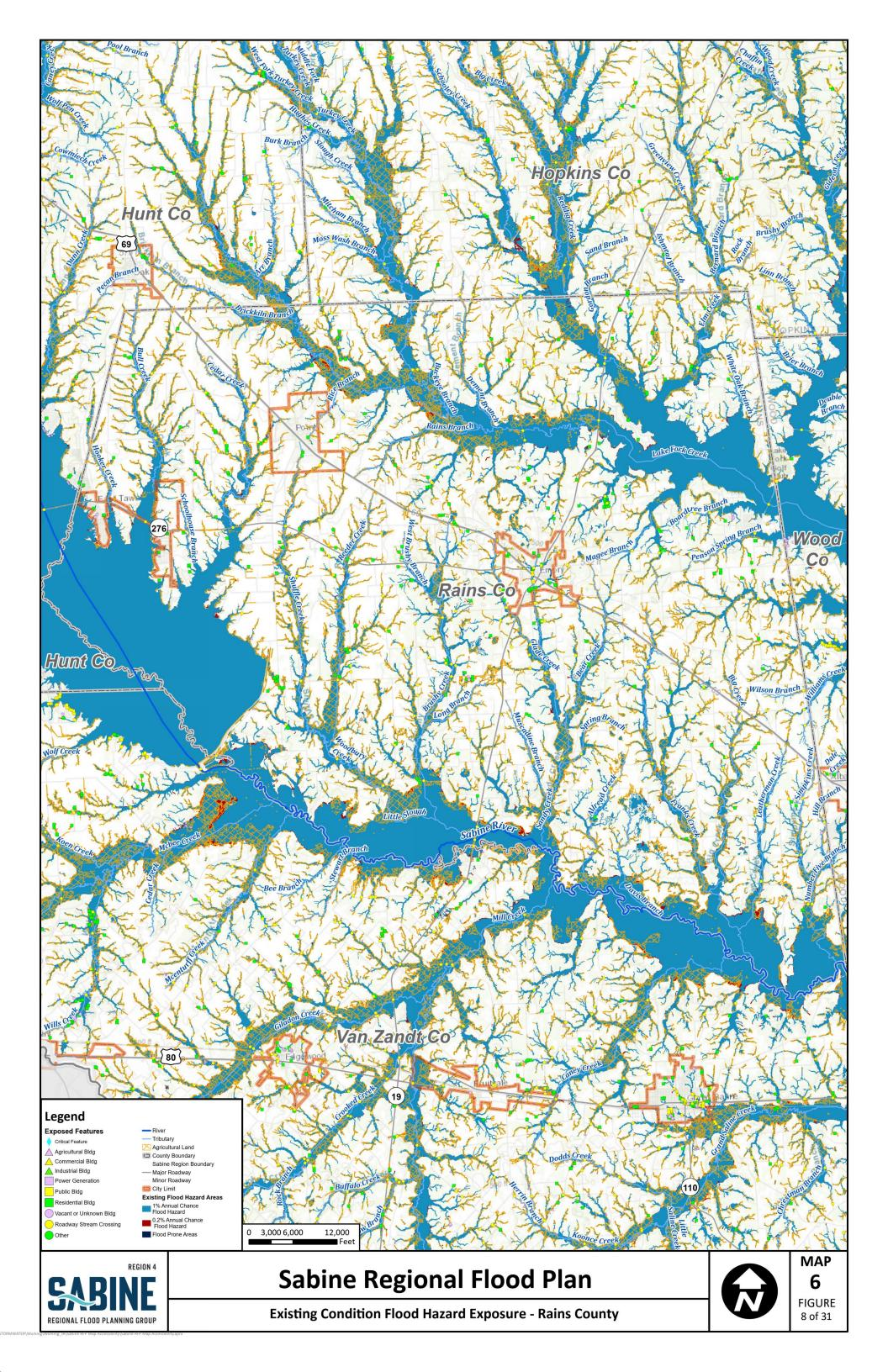


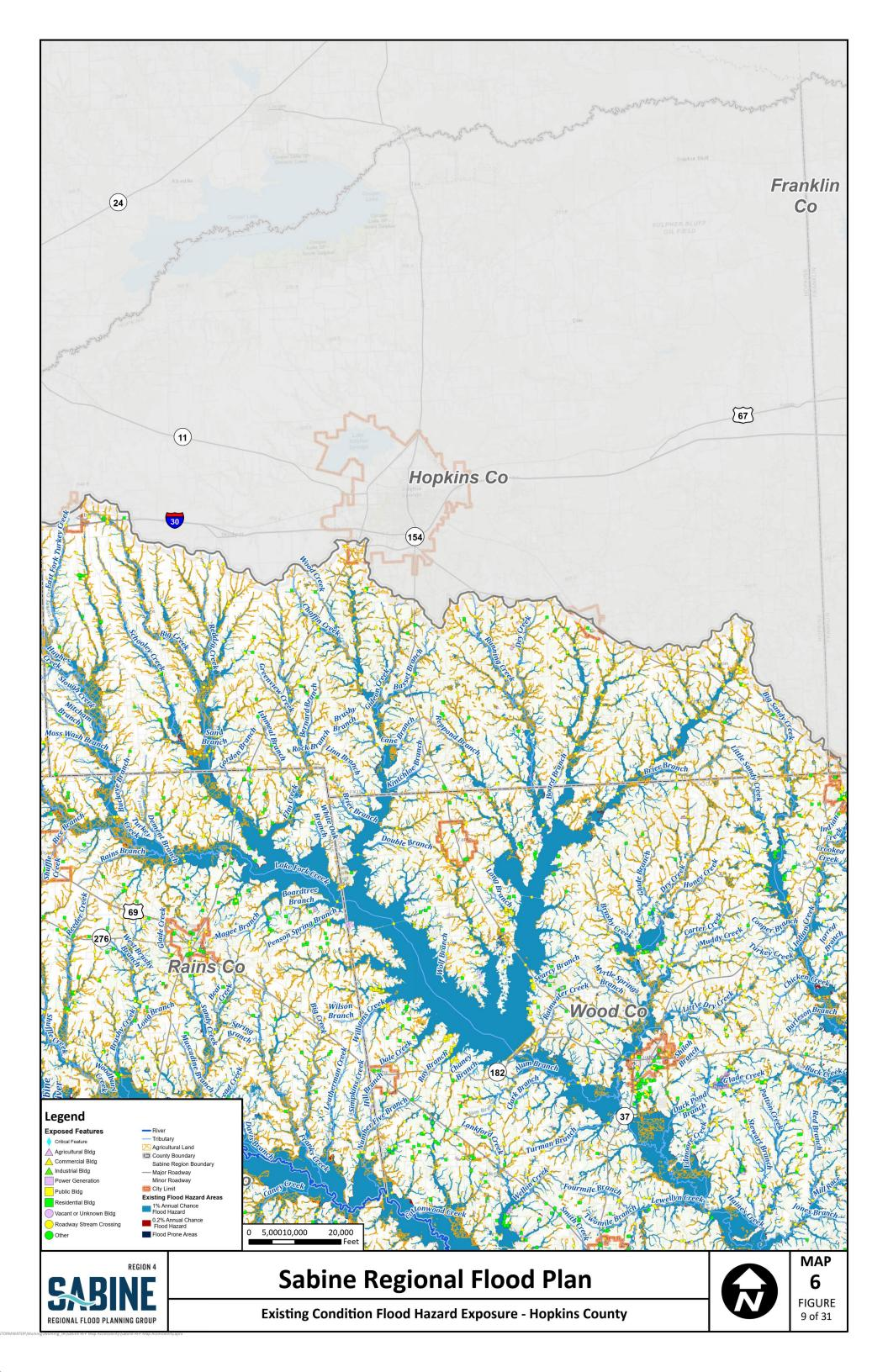


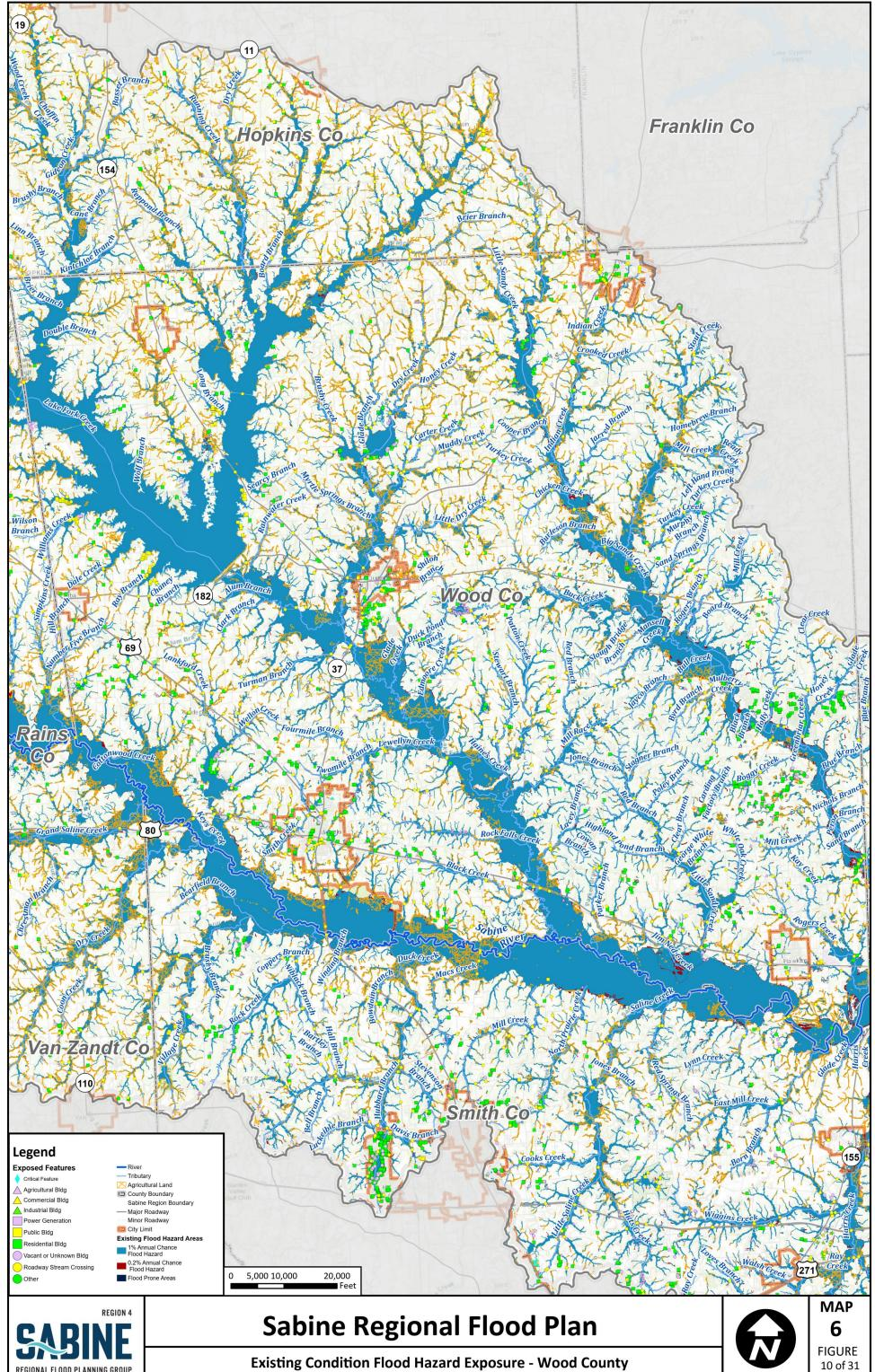






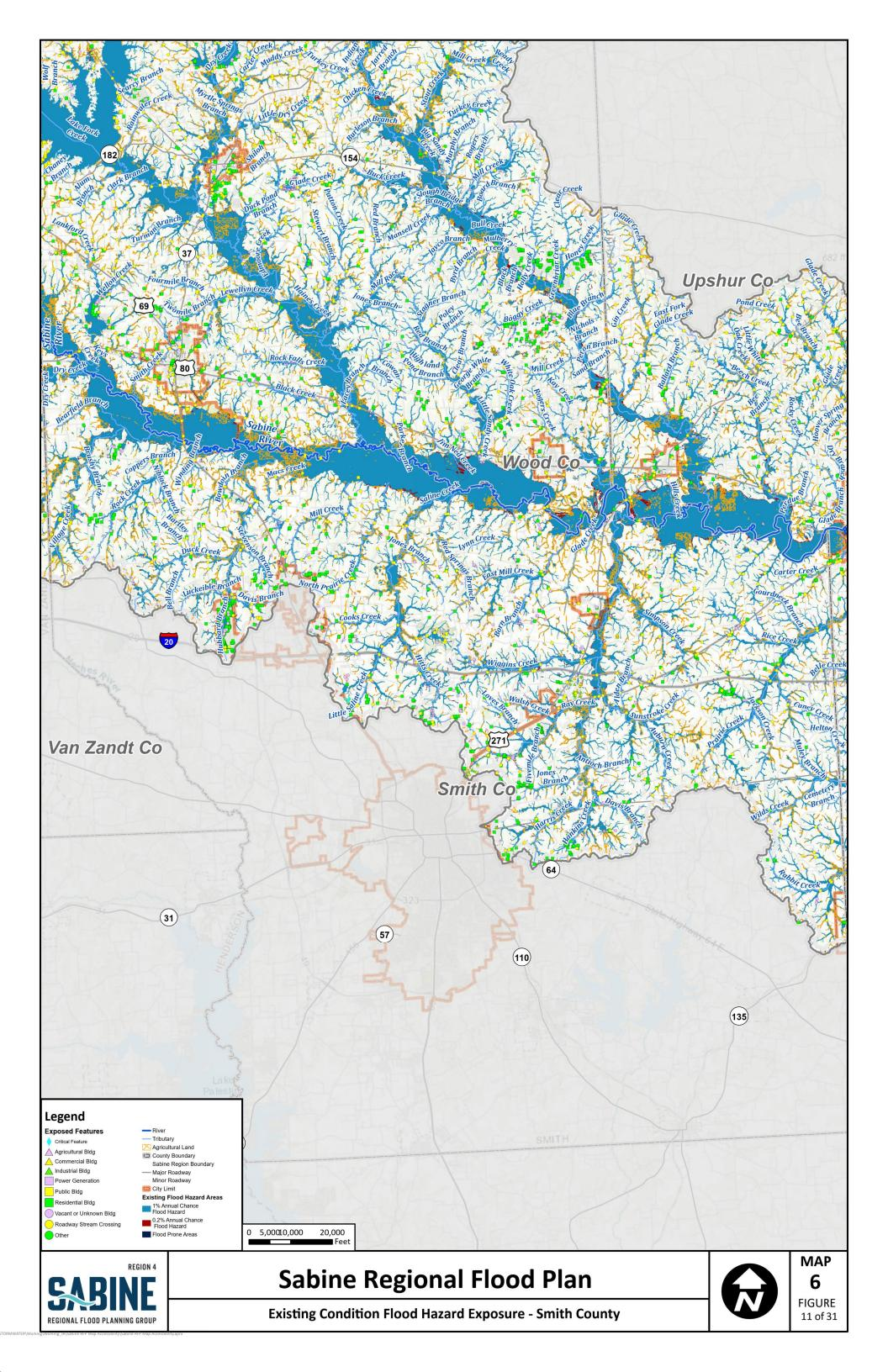


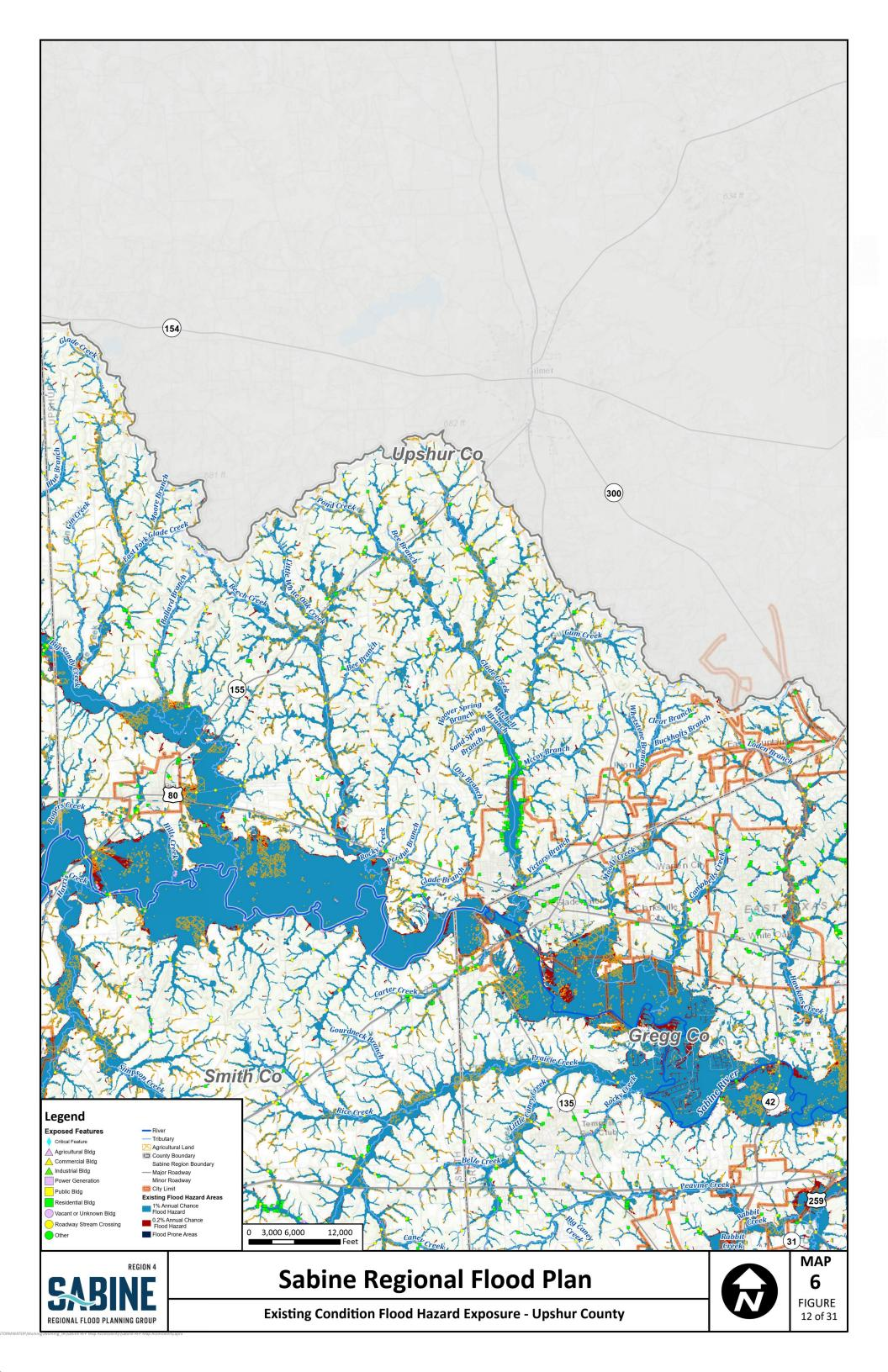


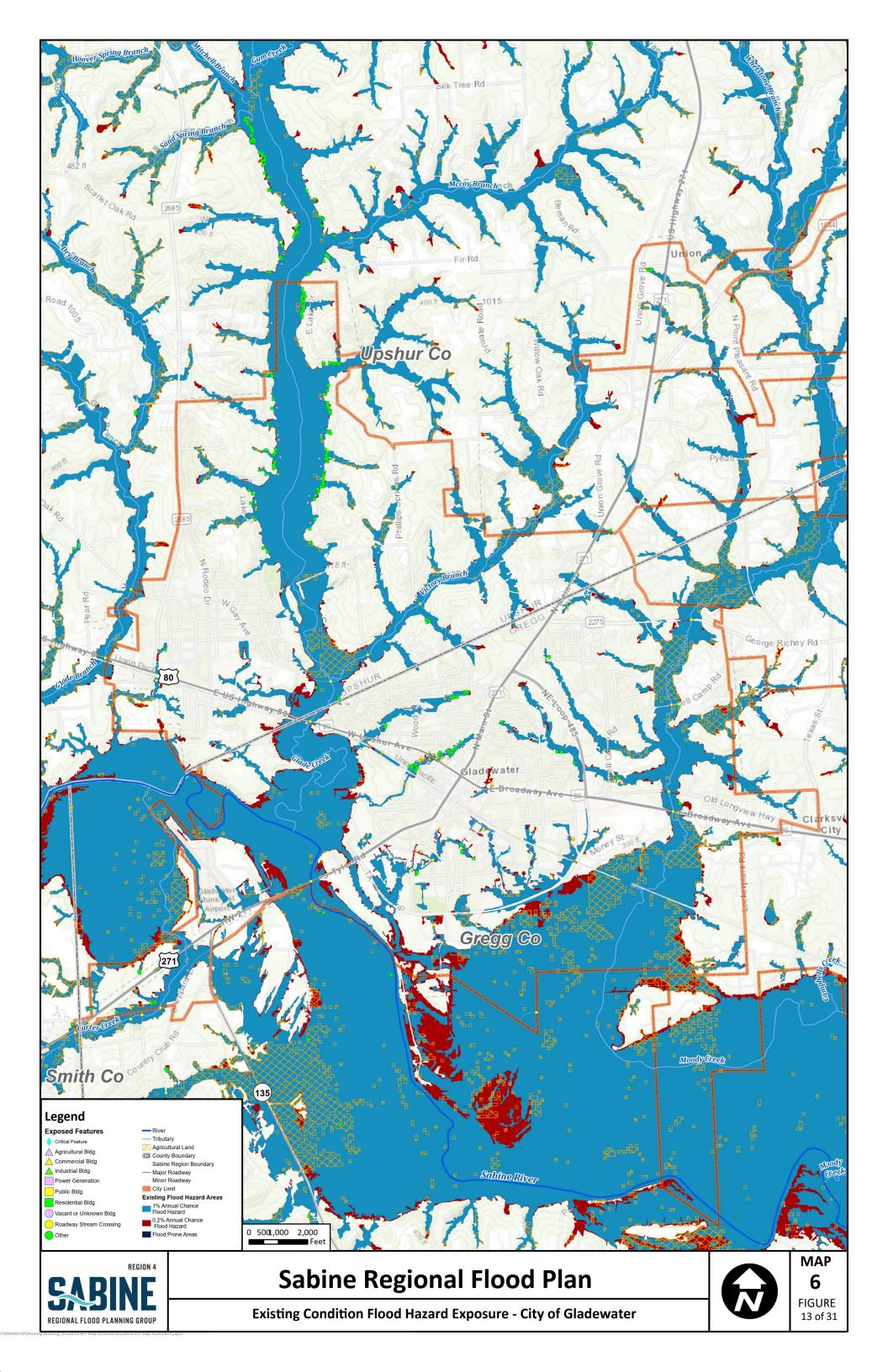


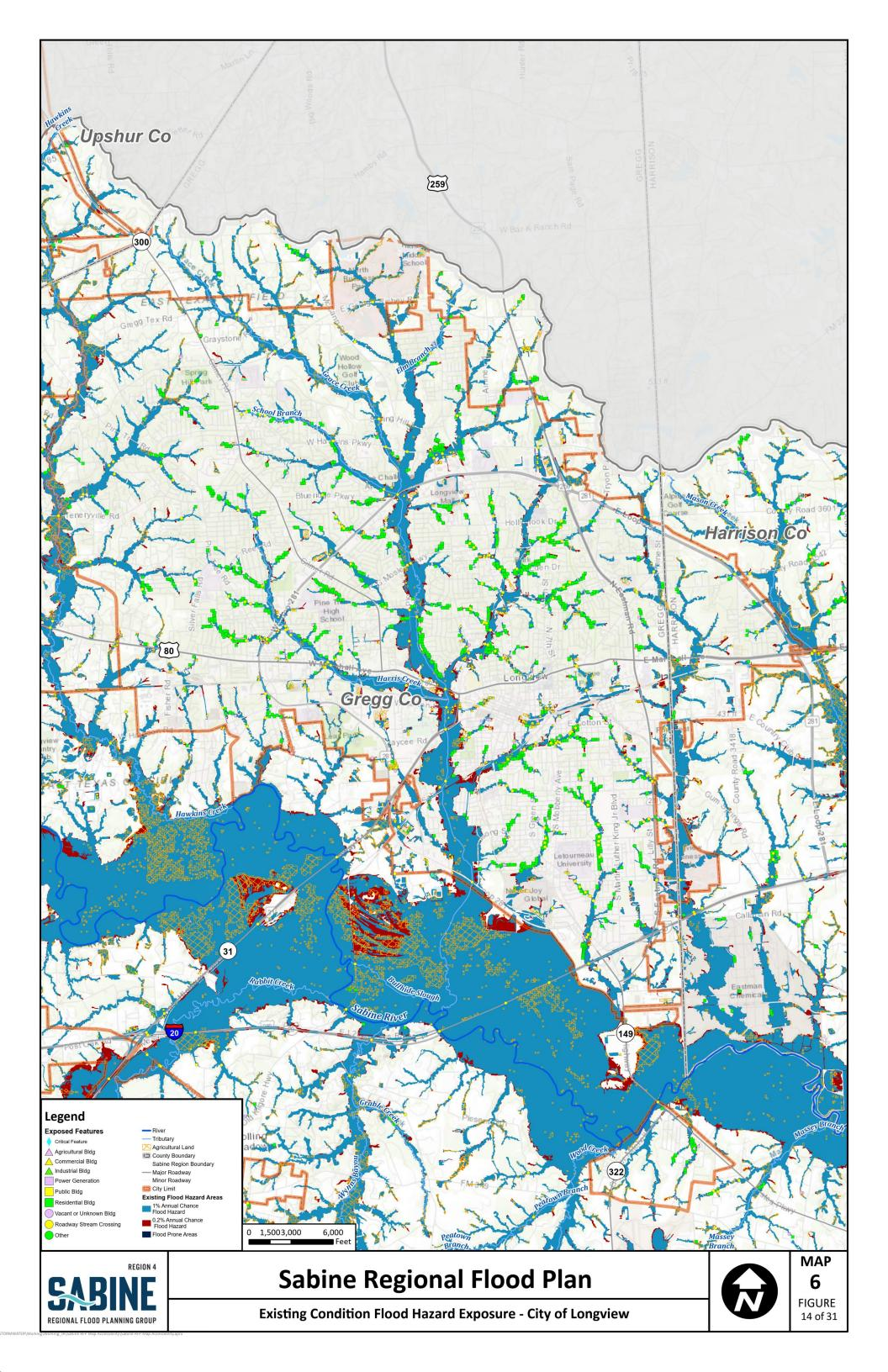
REGIONAL FLOOD PLANNING GROUP

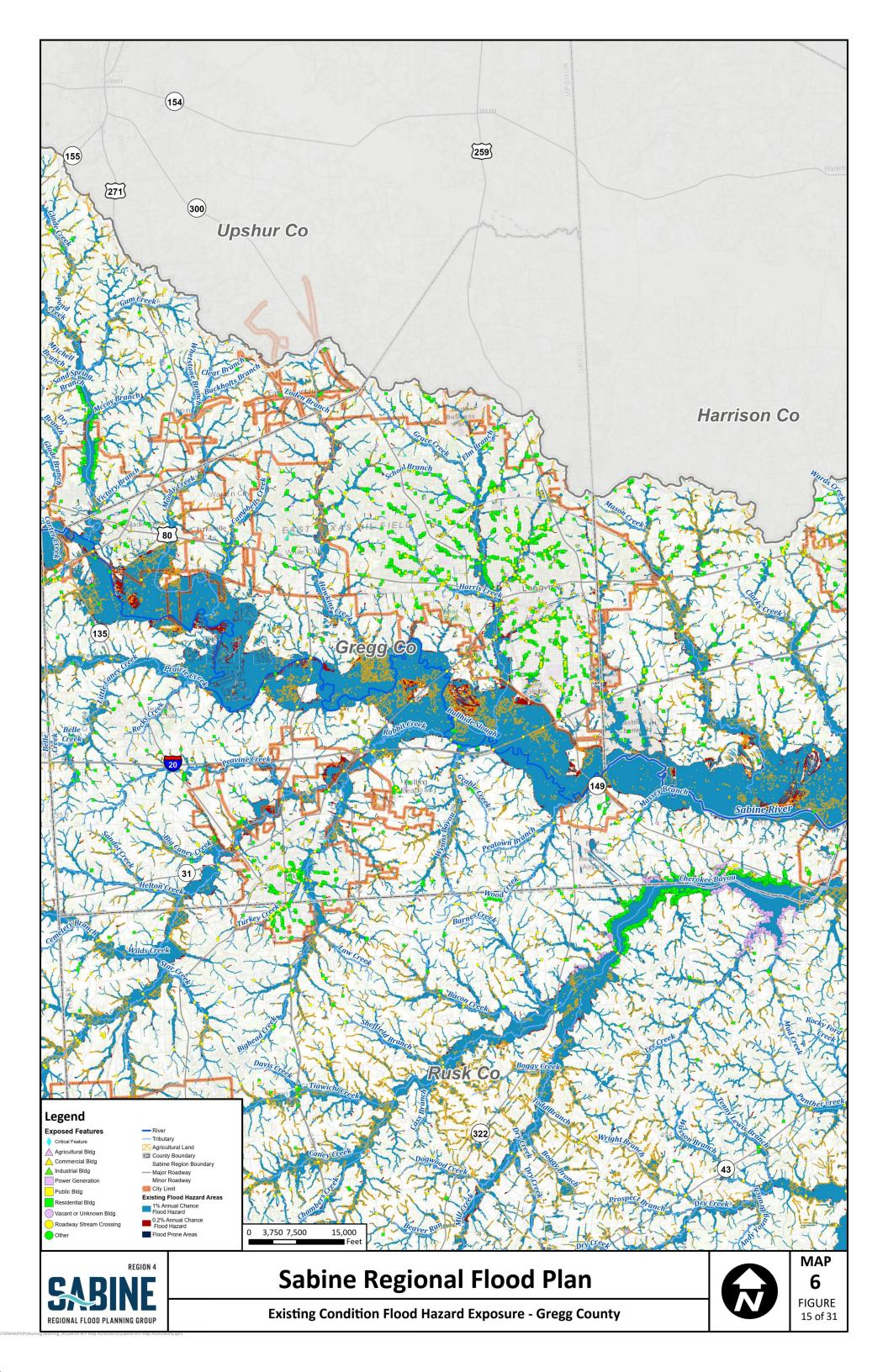
**Existing Condition Flood Hazard Exposure - Wood County** 

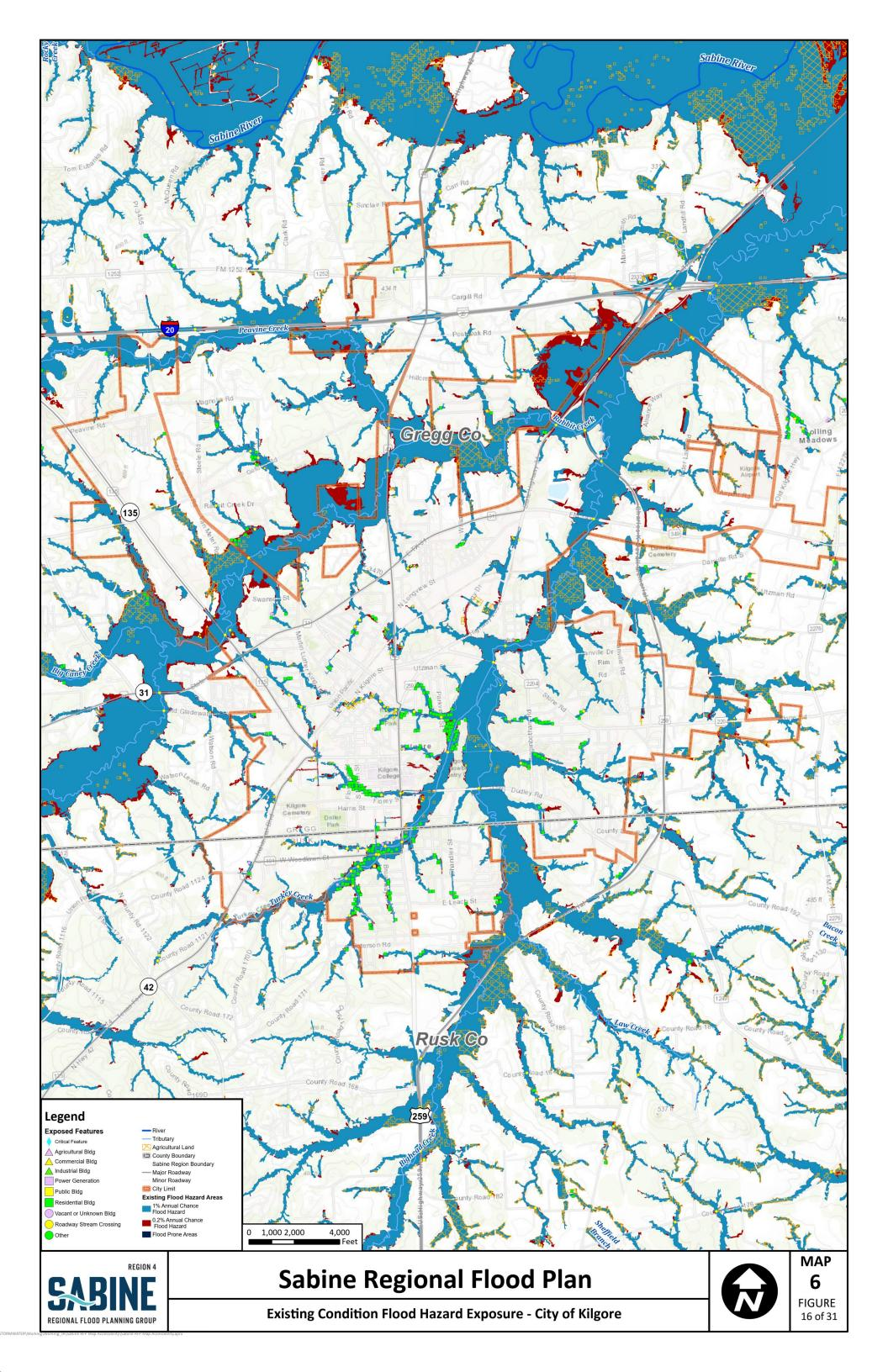


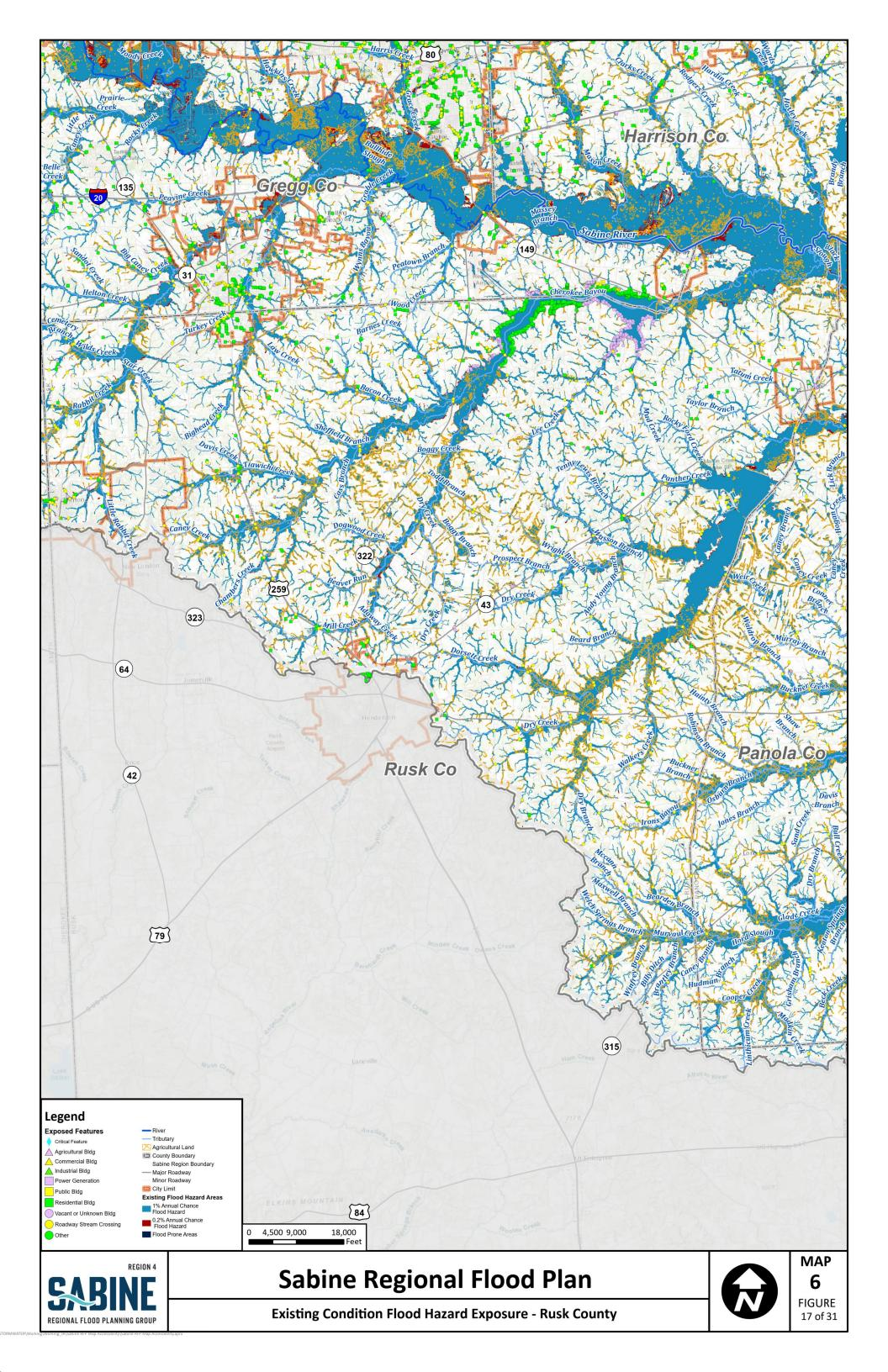


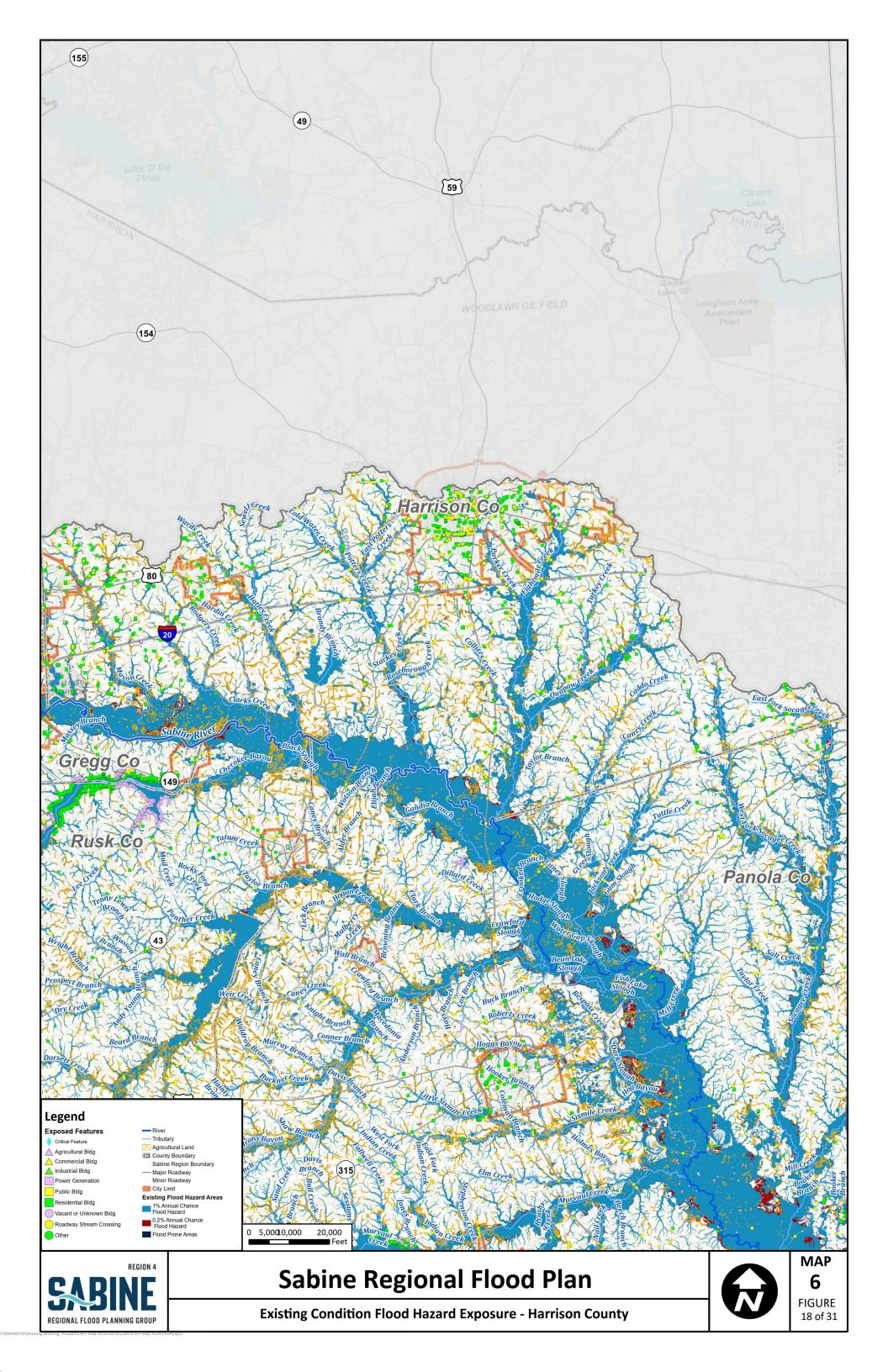


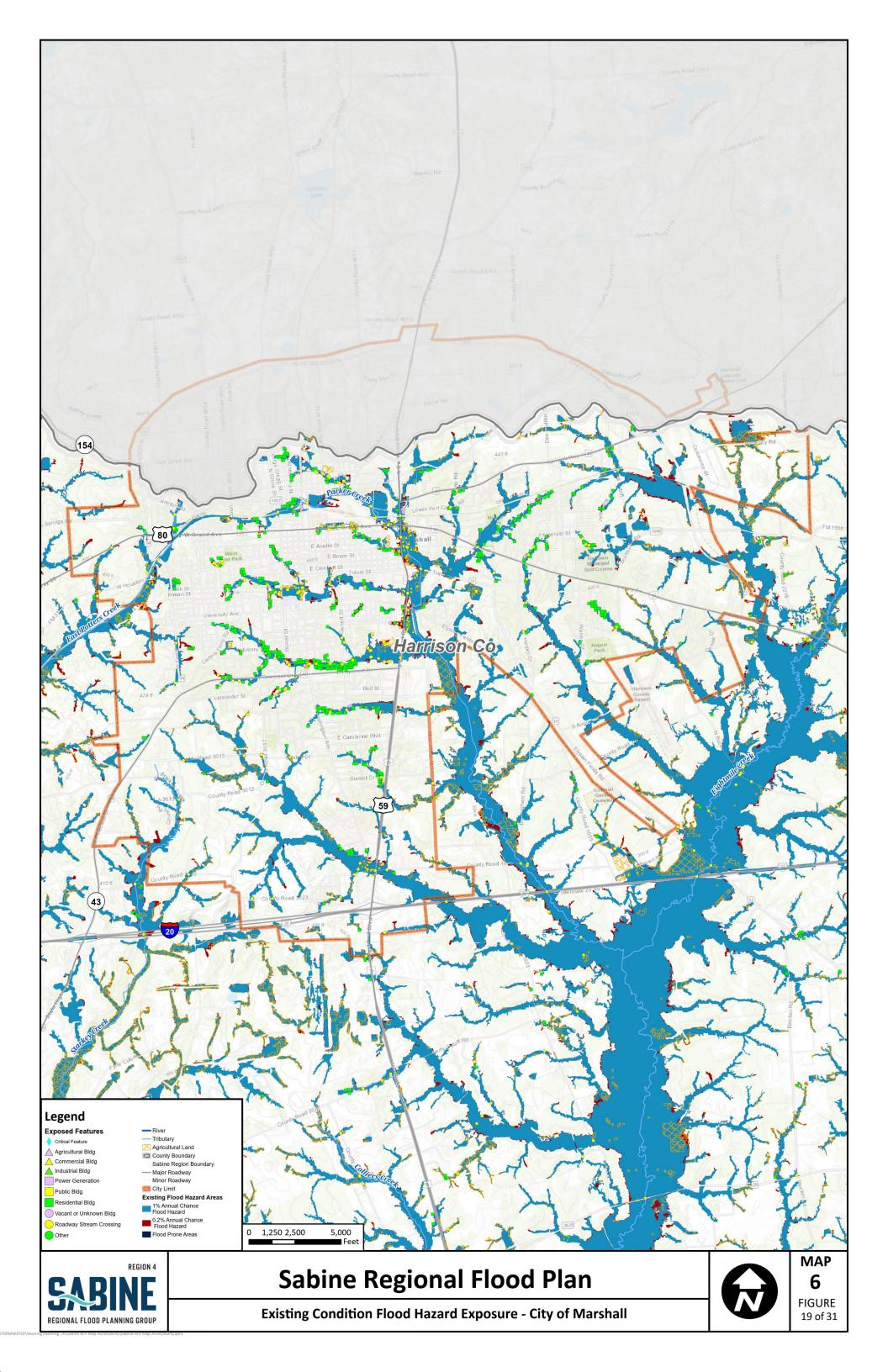


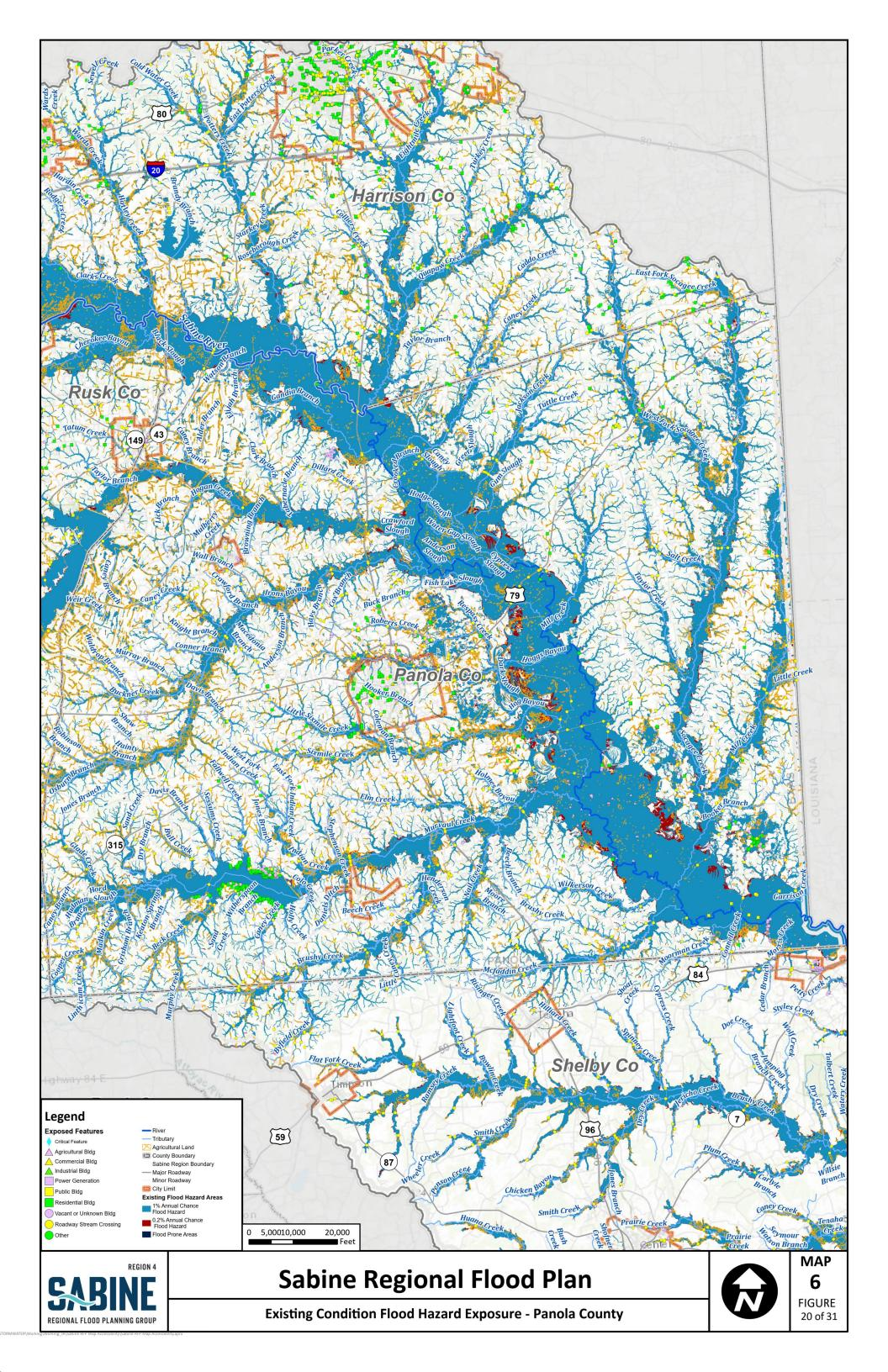


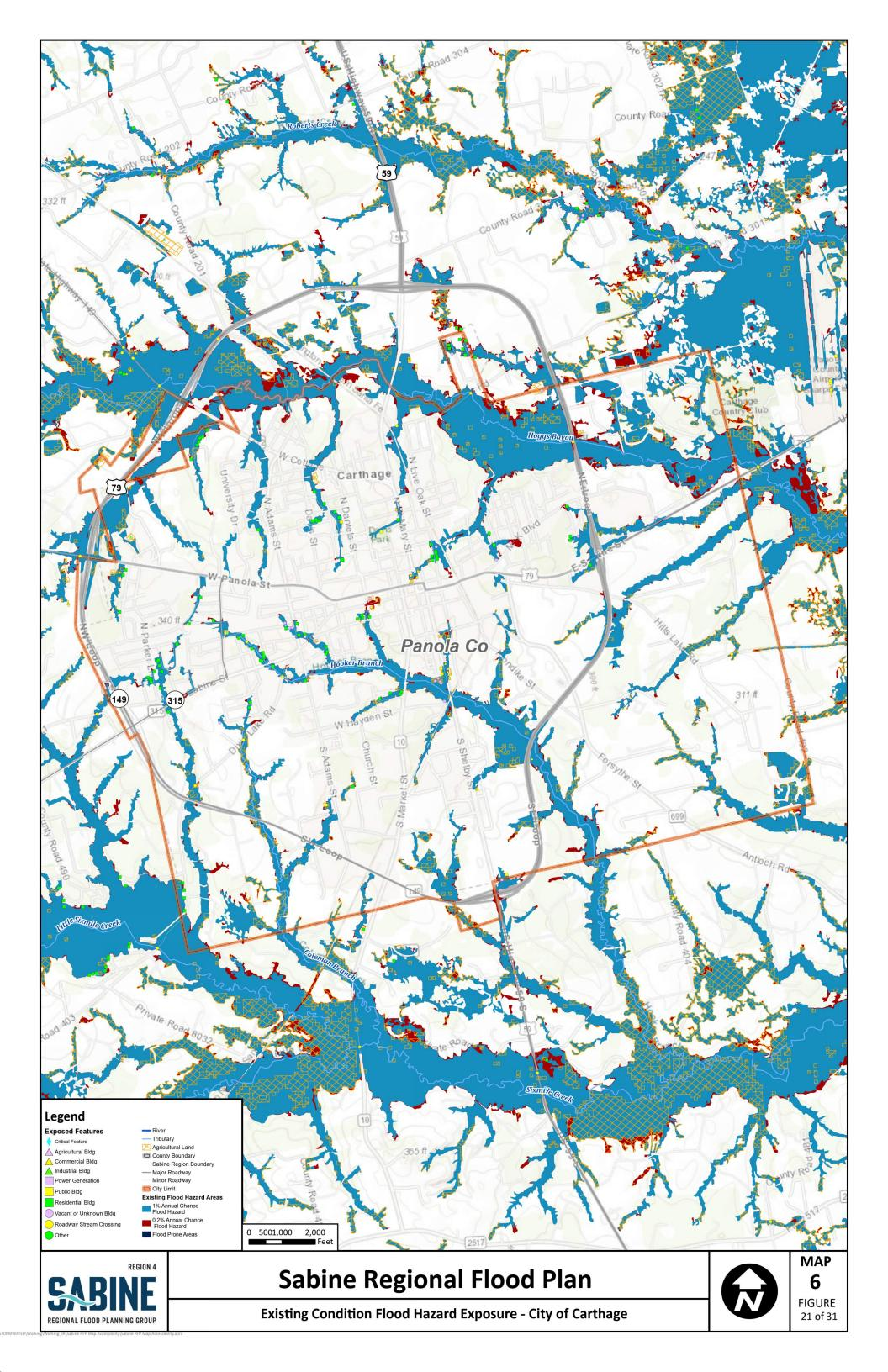


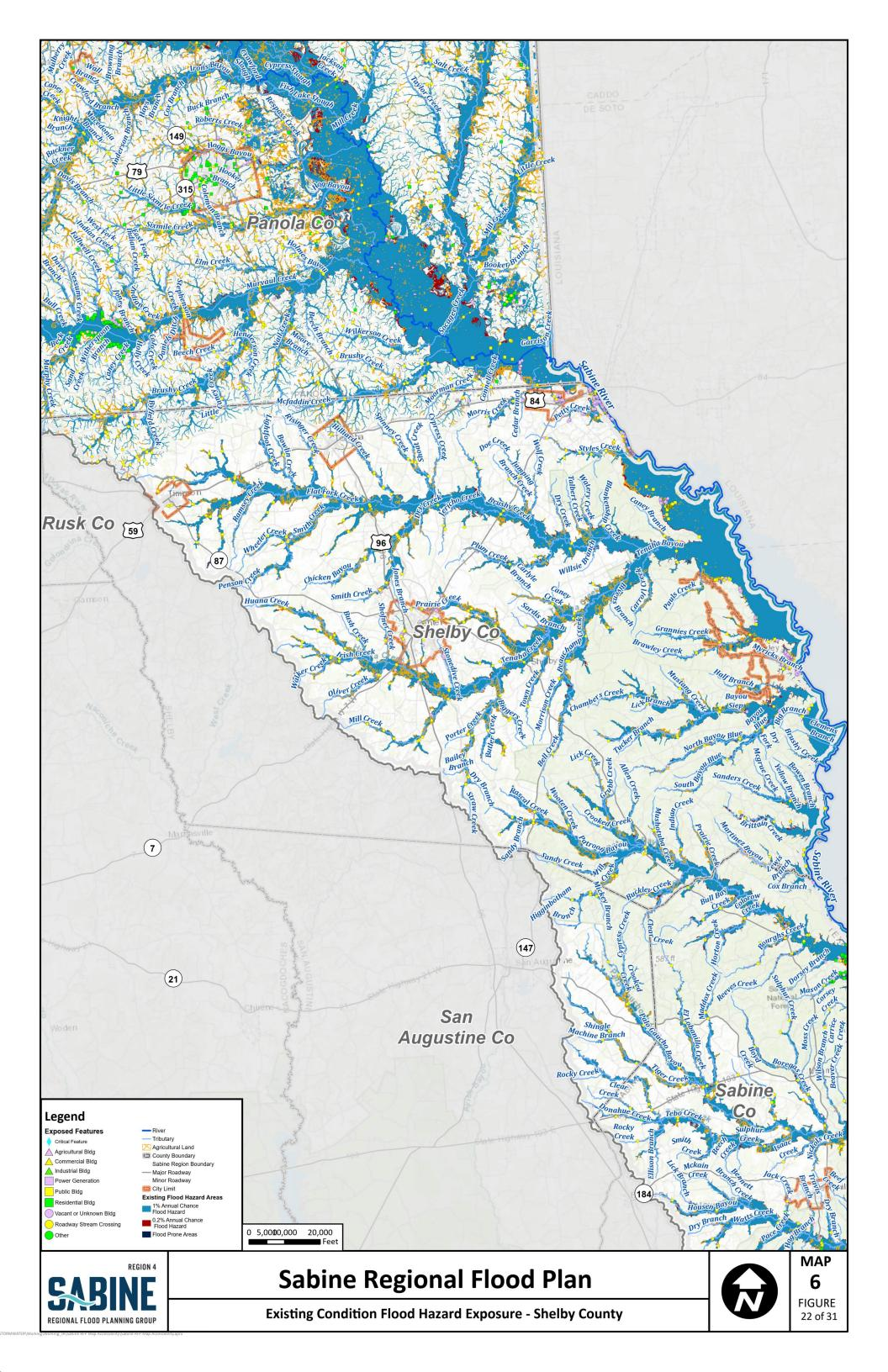


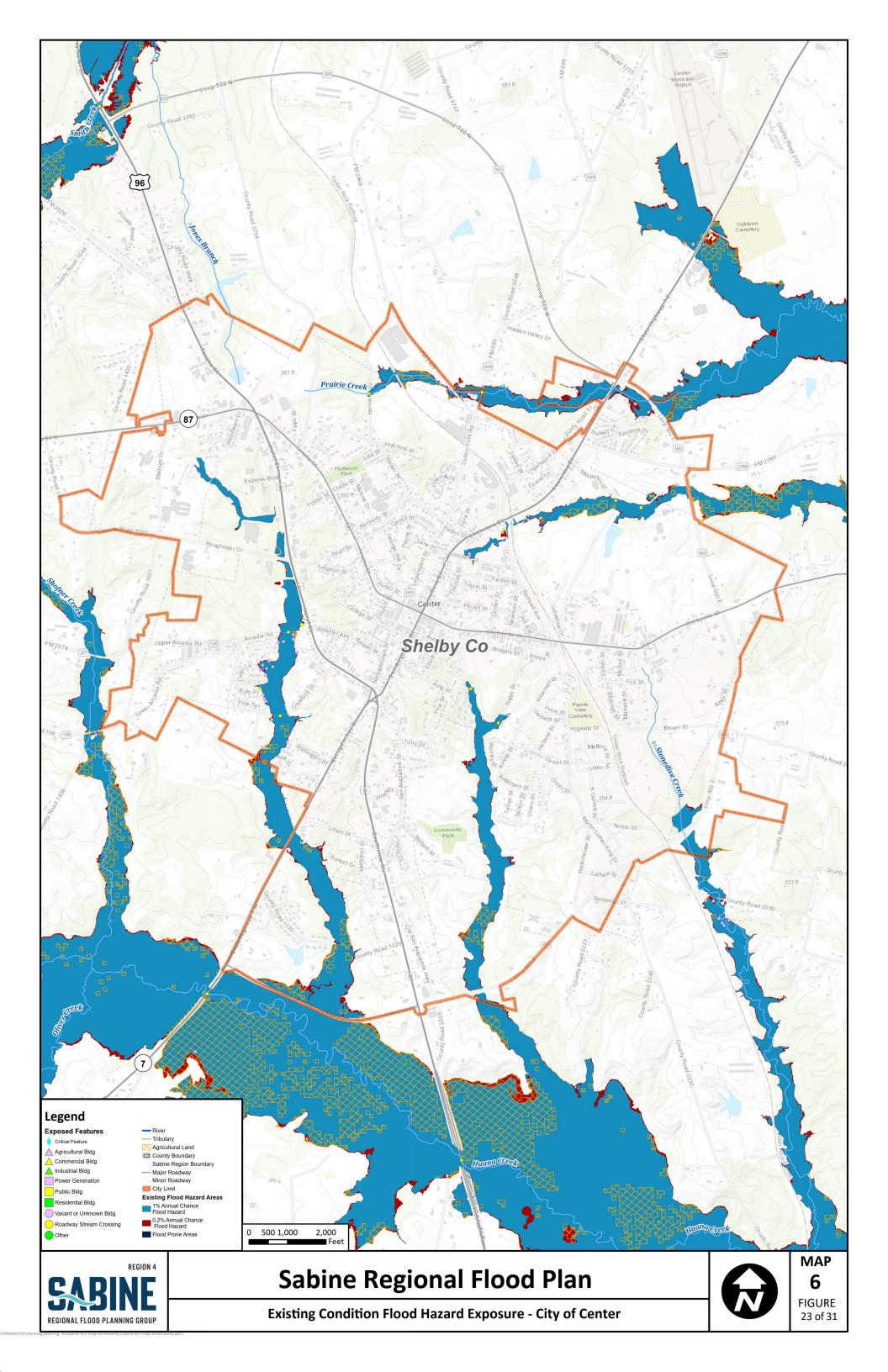


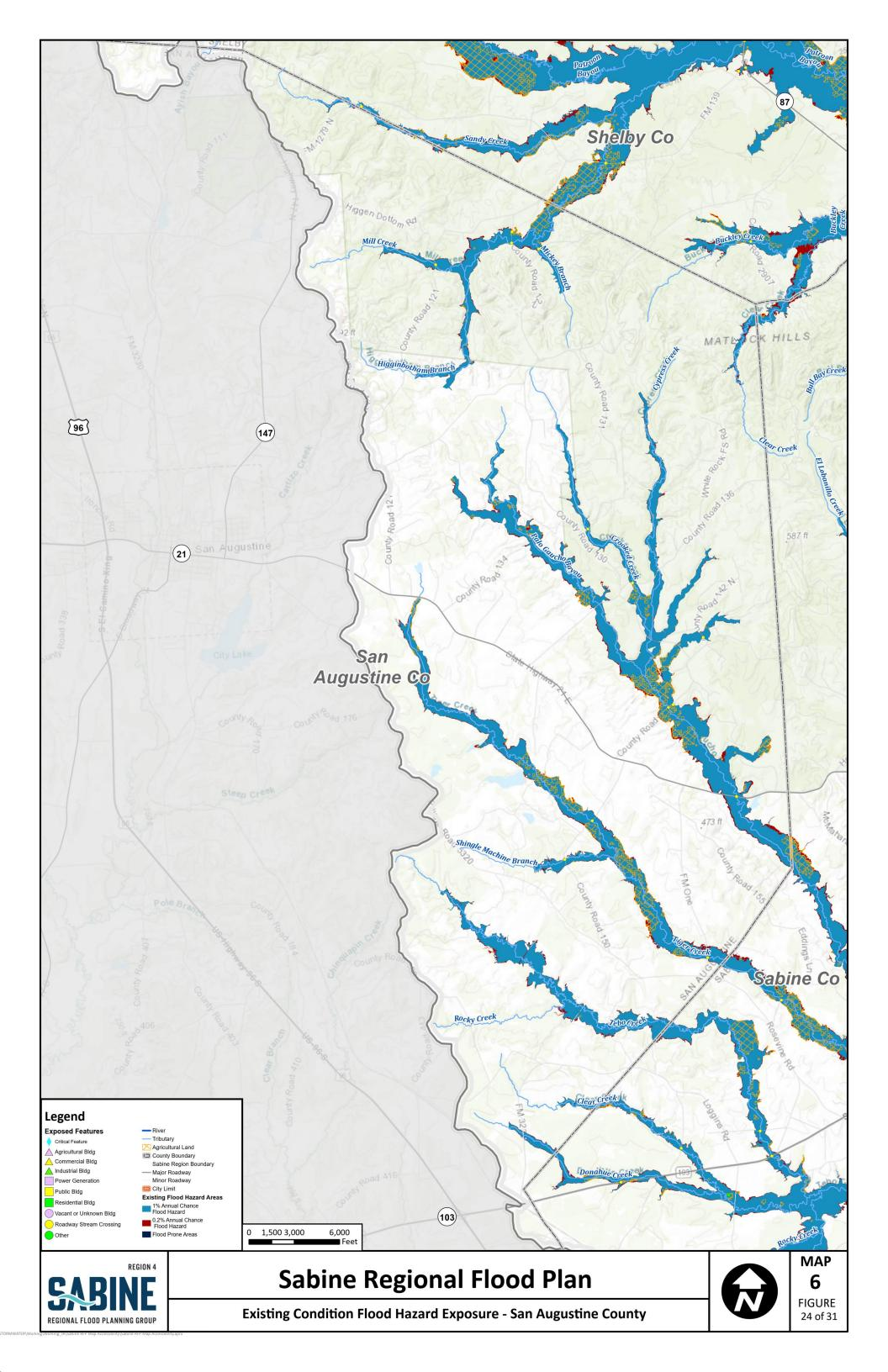


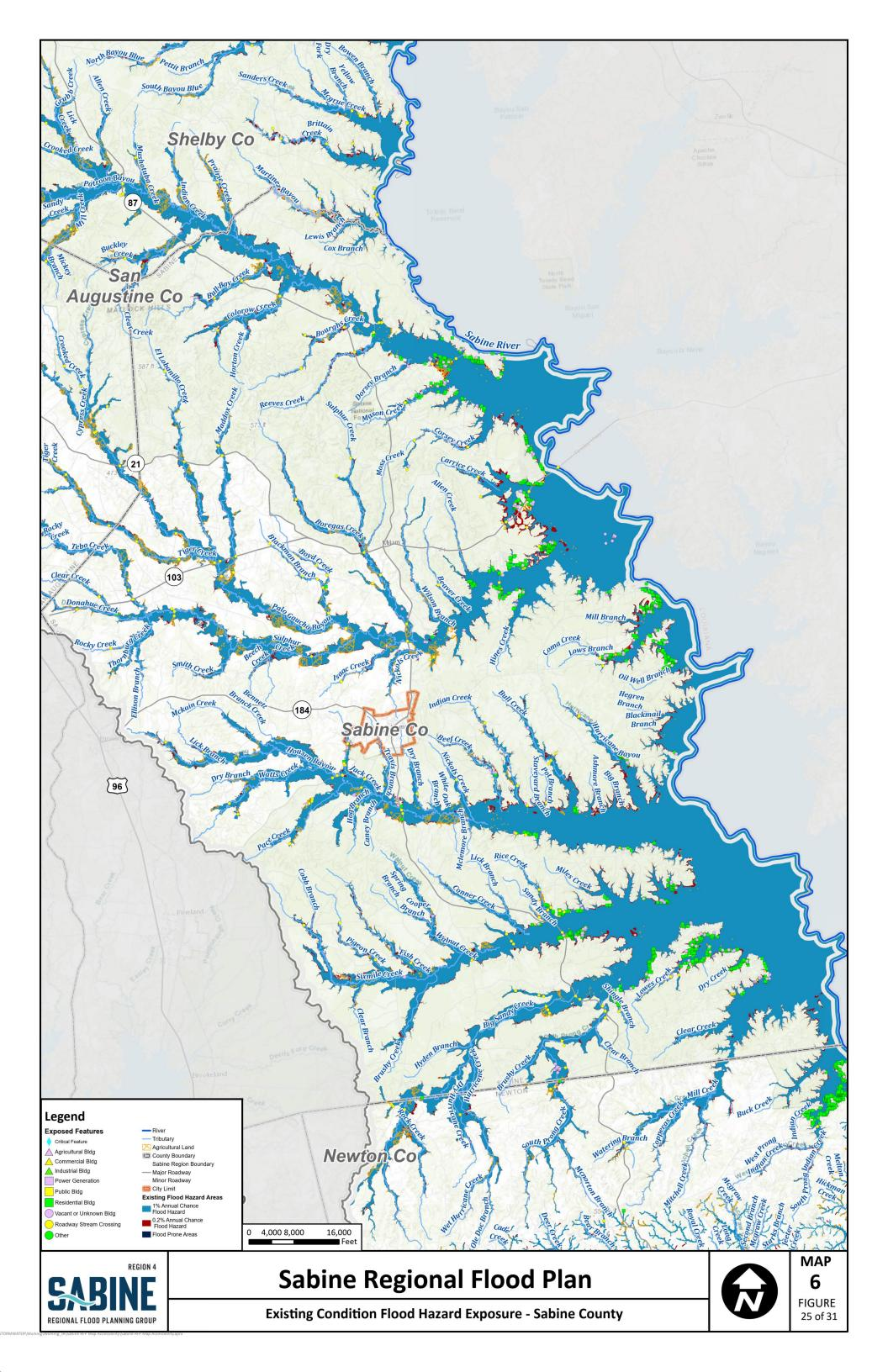


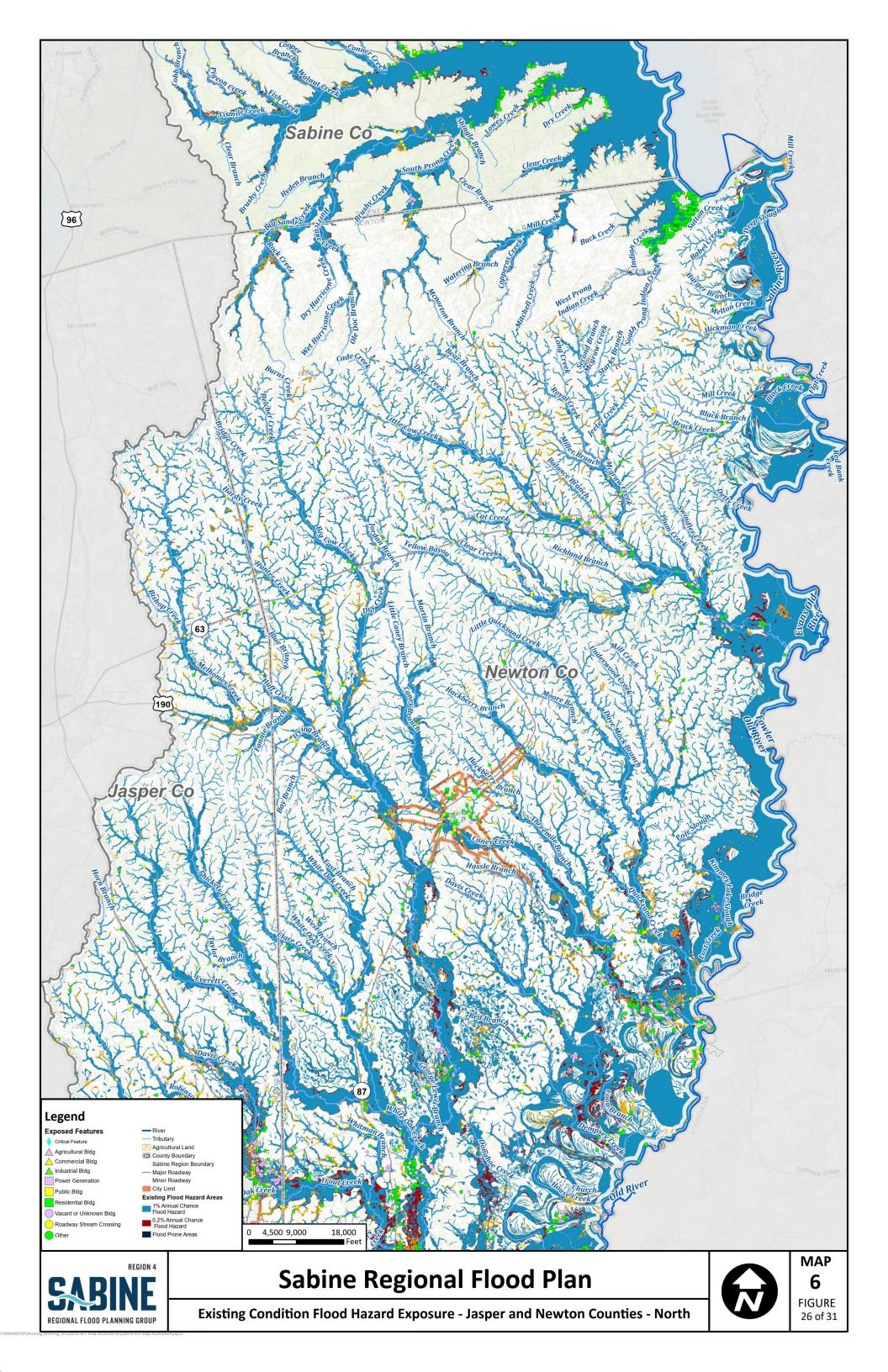


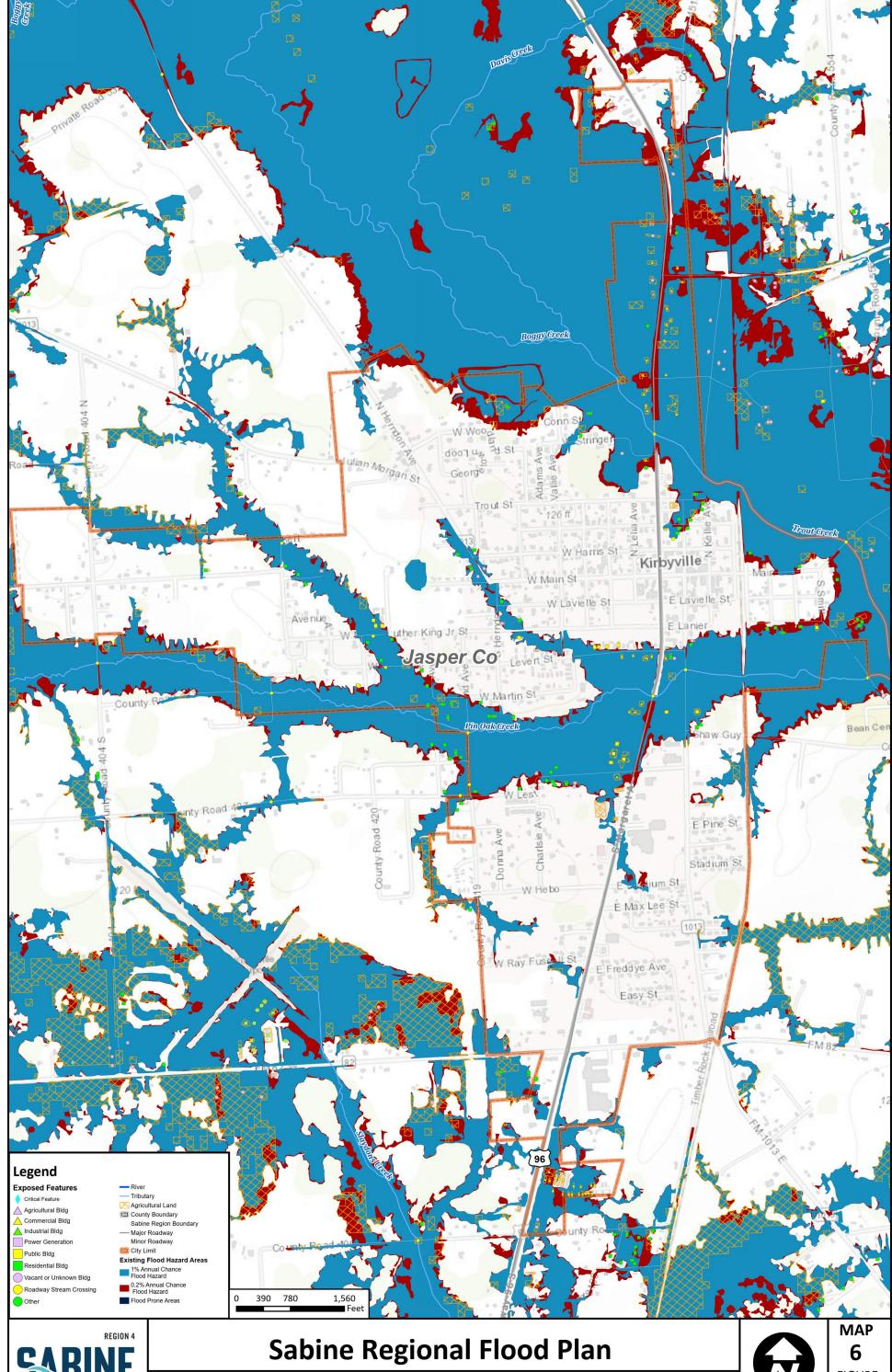










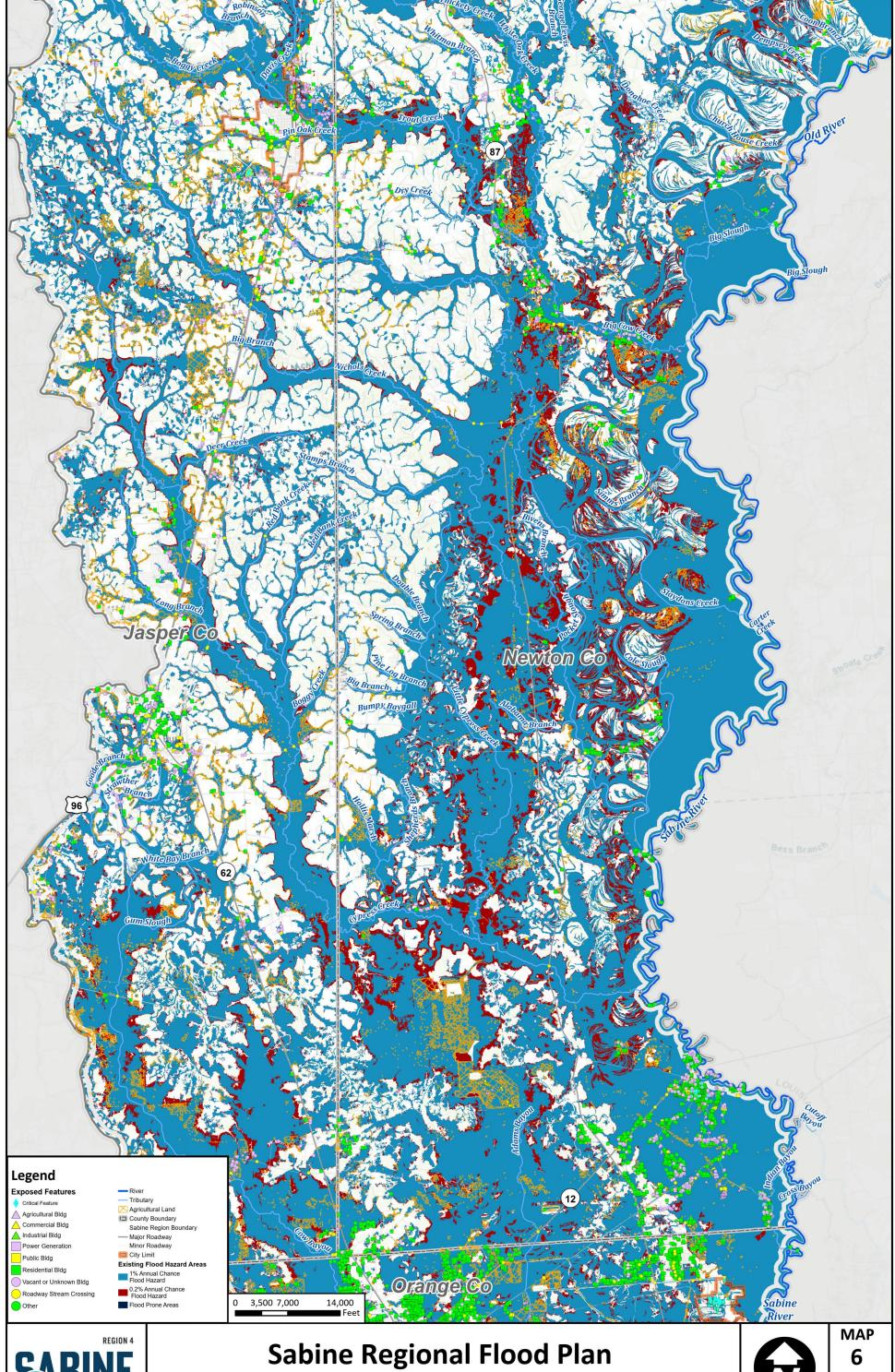


REGIONAL FLOOD PLANNING GROUP



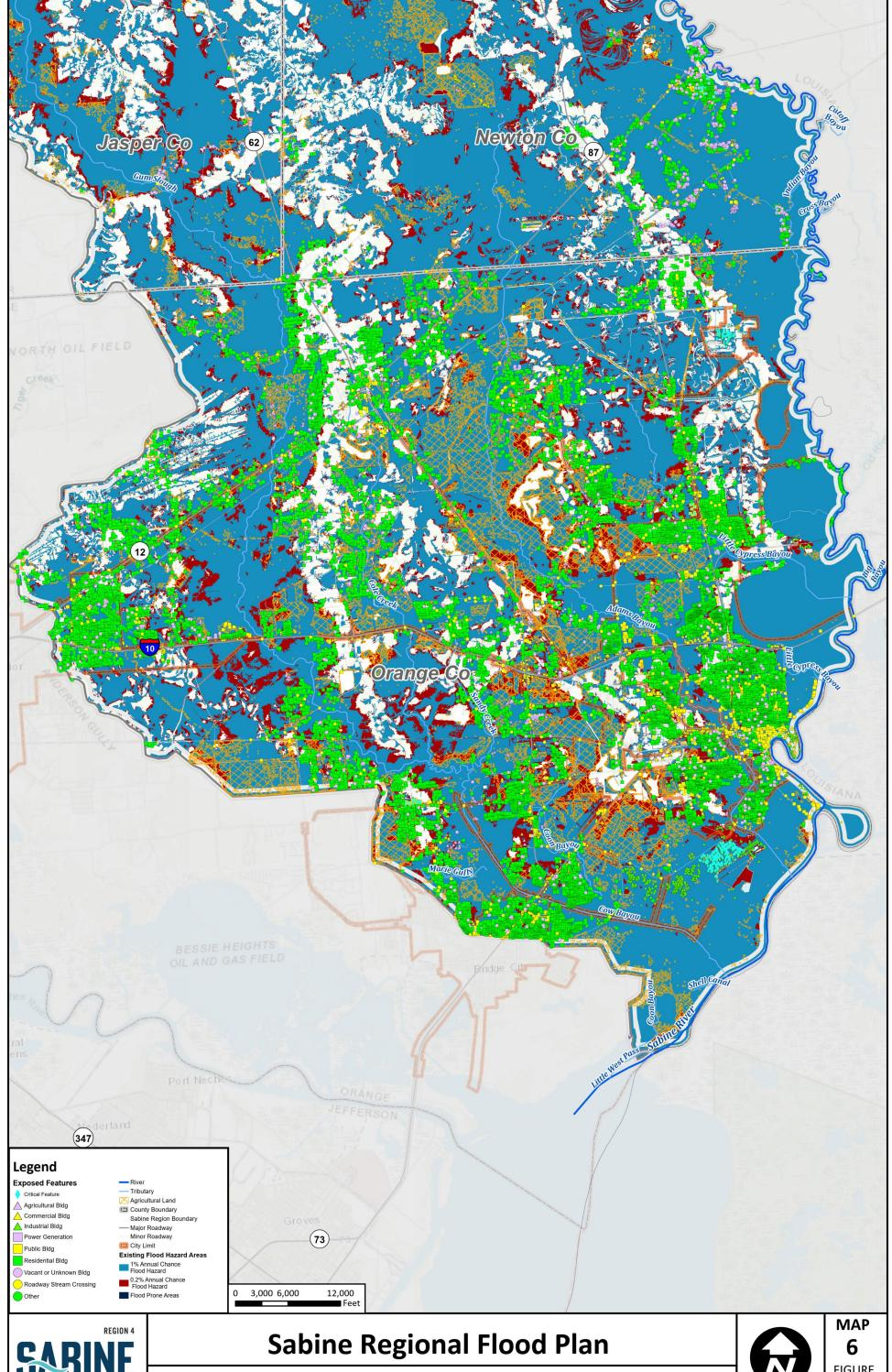
**FIGURE** 27 of 31

**Existing Condition Flood Hazard Exposure - City of Kirbyville** 





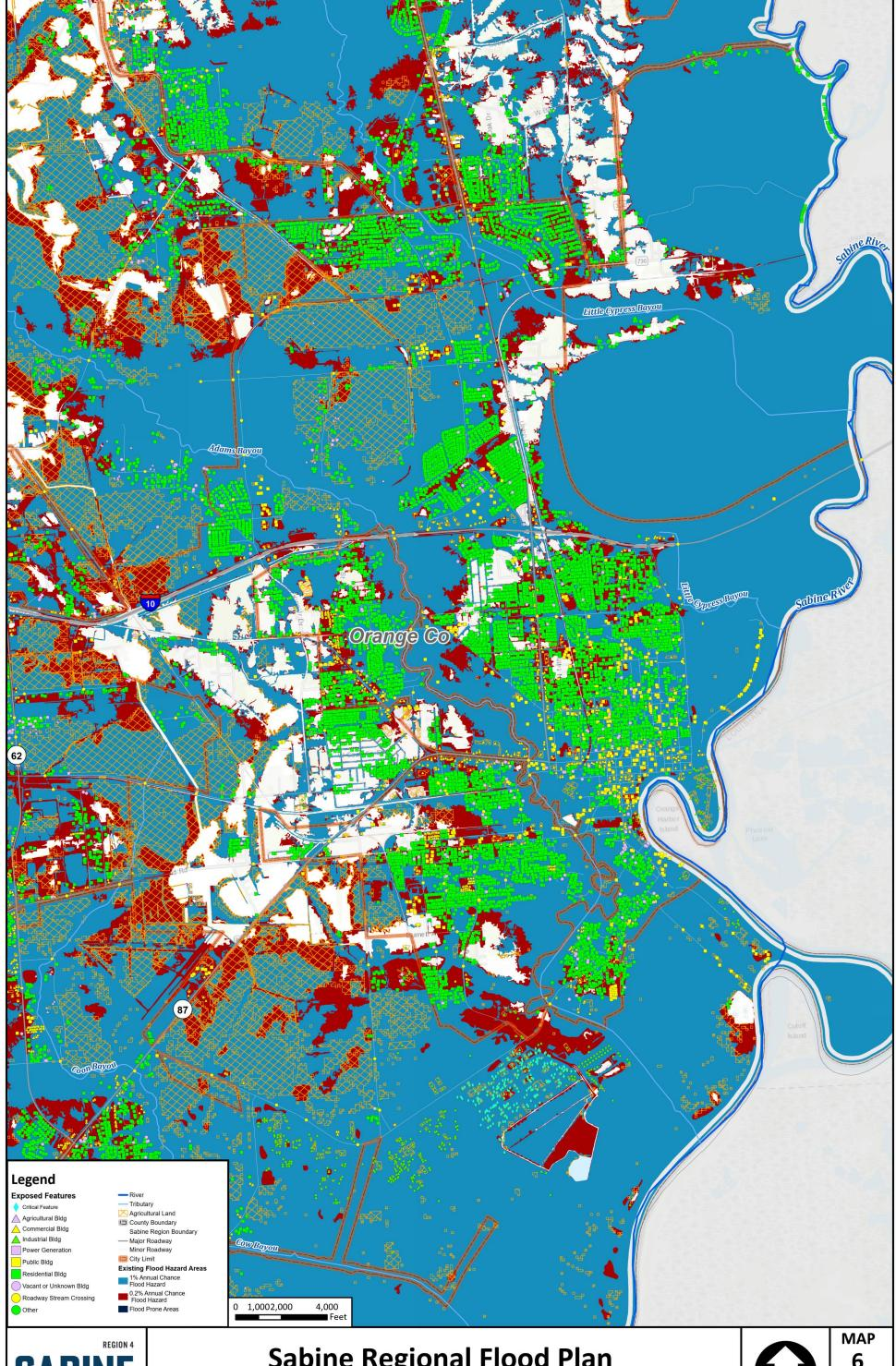








**FIGURE** 29 of 31





## **Sabine Regional Flood Plan**



6 **FIGURE** 30 of 31

